



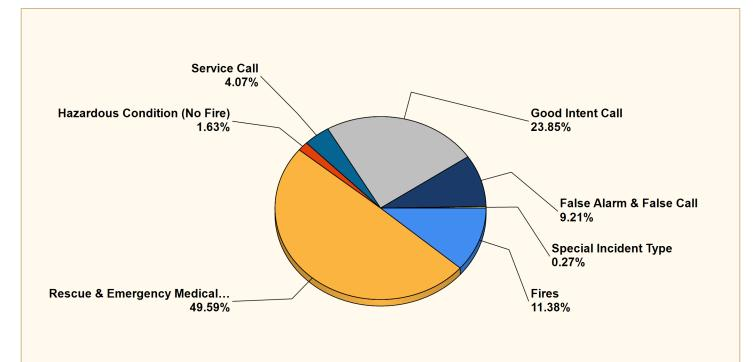


Kerman, CA

This report was generated on 9/3/2022 10:38:50 AM

#### Breakdown by Major Incident Types for Date Range

Zone(s): All Zones | Start Date: 08/01/2022 | End Date: 09/01/2022



MAJOR INCIDENT TYPE	# INCIDENTS	% of TOTAL
Fires	42	11.38%
Rescue & Emergency Medical Service	183	49.59%
Hazardous Condition (No Fire)	6	1.63%
Service Call	15	4.07%
Good Intent Call	88	23.85%
False Alarm & False Call	34	9.21%
Special Incident Type	1	0.27%
TOTAL	369	100%

Only REVIEWED and/or LOCKED IMPORTED incidents are included. Summary results for a major incident type are not displayed if the count is zero.



emergencyreporting.com Doc Id: 553 Page # 1 of 2

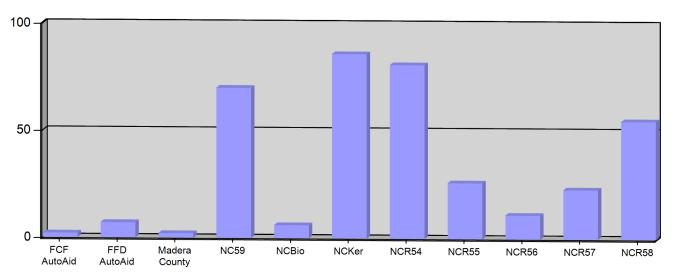
#### Kerman, CA

This report was generated on 9/3/2022 10:56:28 AM



#### Incident Count per Zone for Date Range

Start Date: 08/01/2022 | End Date: 09/01/2022



ZONE	# INCIDENTS
FCF AutoAid - Fresno County AutoAid	2
FFD AutoAid - Fresno City Auto/Mutal Aid	7
Madera County - Madera County Fire	2
NC59 - North Central Metro, Station 59 Service Area	70
NCBio - North Central Biola	6
NCKer - North Central Kerman	86
NCR54 - North Central Rural, Station 54 Service Area	81
NCR55 - North Central Rural, Station 55 Service Area	26
NCR56 - North Central Rural, Station 56 Service Area	11
NCR57 - North Central Rural, Station 57 Service Area	23
NCR58 - North Central Rural, Station 58 Service Area	55
TOTAL:	369

Zone information is defined on the Basic Info 3 screen of an incident. Only REVIEWED incidents included. Archived Zones cannot be unarchived.



emergencyreporting.com Doc Id: 270 Page # 1 of 1

Kerman, CA

This report was generated on 9/3/2022 10:57:12 AM



#### Count of Incidents by Incident Type for Incident Status for Date Range

Incident Status(s): All Incident Statuses | Sort By: IncidentType | Start Date: 08/01/2022 | End Date: 09/01/2022

INCIDENT TYPE	# INCIDENTS		
100 - Fire, other	3		
111 - Building fire	3		
112 - Fires in structure other than in a building	1		
113 - Cooking fire, confined to container	1		
118 - Trash or rubbish fire, contained	3		
122 - Fire in motor home, camper, recreational vehicle	1		
131 - Passenger vehicle fire	7		
140 - Natural vegetation fire, other	10		
142 - Brush or brush-and-grass mixture fire	2		
151 - Outside rubbish, trash or waste fire	3		
154 - Dumpster or other outside trash receptacle fire	1		
160 - Special outside fire, other	6		
173 - Cultivated trees or nursery stock fire	1		
311 - Medical assist, assist EMS crew	40		
320 - Emergency medical service, other	2		
321 - EMS call, excluding vehicle accident with injury	105		
322 - Motor vehicle accident with injuries	18		
323 - Motor vehicle/pedestrian accident (MV Ped)	2		
324 - Motor vehicle accident with no injuries.	12		
331 - Lock-in (if lock out , use 511 )	1		
352 - Extrication of victim(s) from vehicle	1		
356 - High-angle rescue	1		
363 - Swift water rescue	1		
420 - Toxic condition, other	1		
440 - Electrical wiring/equipment problem, other	1		
444 - Power line down	2		
445 - Arcing, shorted electrical equipment	2		
500 - Service Call, other	2		
511 - Lock-out	1		
520 - Water problem, other	1		
550 - Public service assistance, other	7		
551 - Assist police or other governmental agency	1		
561 - Unauthorized burning	2		
571 - Cover assignment, standby, moveup	1		
600 - Good intent call, other	1		
611 - Dispatched & cancelled en route	67		
621 - Wrong location	1		
622 - No incident found on arrival at dispatch address	9		

This report displays Incidents by Incident type for the selected Incident Status (es) and chosen date range. Nemsis 2 & 3 Incidents Included.



emergencyreporting.com Doc Id: 1673 Page # 1 of 2

Total Incidents	s 369
900 - Special type of incident, other	1
745 - Alarm system activation, no fire - unintentional	7
744 - Detector activation, no fire - unintentional	2
743 - Smoke detector activation, no fire - unintentional	5
740 - Unintentional transmission of alarm, other	2
736 - CO detector activation due to malfunction	3
735 - Alarm system sounded due to malfunction	5
733 - Smoke detector activation due to malfunction	1
731 - Sprinkler activation due to malfunction	1
700 - False alarm or false call, other	8
671 - HazMat release investigation w/no HazMat	1
653 - Smoke from barbecue, tar kettle	1
651 - Smoke scare, odor of smoke	8

This report displays Incidents by Incident type for the selected Incident Status (es) and chosen date range. Nemsis 2 & 3 Incidents Included.



Page # 2 of 2

Kerman, CA

This report was generated on 9/3/2022 11:00:34 AM

#### Incident Count per Apparatus per Zone for Date Range

Start Date: 08/01/2022 | End Date: 09/01/2022

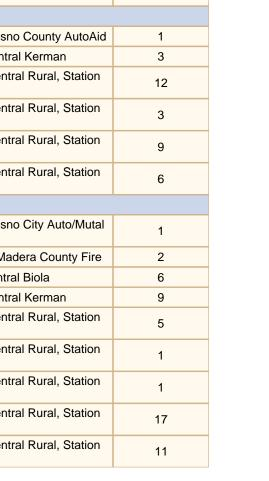
ZONE	# INCIDENTS			
APPARATUS: BC02				
NCR58 - North Central Rural, Station 58 Service Area	1			
APPARATUS: BC56				
FFD AutoAid - Fresno City Auto/Mutal Aid	1			
NCR54 - North Central Rural, Station 54 Service Area	6			
NCR55 - North Central Rural, Station 55 Service Area	2			
NCR56 - North Central Rural, Station 56 Service Area	1			
NCR57 - North Central Rural, Station 57 Service Area	2			
NCR58 - North Central Rural, Station 58 Service Area	1			
APPARATUS: BC57				
NCR54 - North Central Rural, Station 54 Service Area	3			
NCR56 - North Central Rural, Station 56 Service Area	1			
NCR58 - North Central Rural, Station 58 Service Area	2			
APPARATUS: BC58				
NC59 - North Central Metro, Station 59 Service Area	2			
NCR54 - North Central Rural, Station 54 Service Area	4			
NCR55 - North Central Rural, Station 55 Service Area	2			
NCR58 - North Central Rural, Station 58 Service Area	4			
APPARATUS: C55				
NCR54 - North Central Rural, Station 54 Service Area	1			
APPARATUS: E11				
NC59 - North Central Metro, Station 59 Service Area	1			
NCR58 - North Central Rural, Station 58 Service Area	1			
APPARATUS: E18				
NCR58 - North Central Rural, Station 58 Service Area	1			
APPARATUS: E19				
FFD AutoAid - Fresno City Auto/Mutal Aid	2			



EMERGENCY REPORTING\* emergencyreporting.com Doc Id: 832

Page # 1 of 4

ZONE	<b># INCIDENTS</b>		
APPARATUS: E259			
FFD AutoAid - Fresno City Auto/Mutal Aid	1		
NC59 - North Central Metro, Station 59 Service Area	65		
APPARATUS: E54			
FFD AutoAid - Fresno City Auto/Mutal Aid	3		
NC59 - North Central Metro, Station 59 Service Area	2		
NCR54 - North Central Rural, Station 54 Service Area	75		
NCR56 - North Central Rural, Station 56 Service Area	2		
NCR58 - North Central Rural, Station 58 Service Area	3		
APPARATUS: E55			
NCKer - North Central Kerman	76		
NCR55 - North Central Rural, Station 55 Service Area	26		
NCR56 - North Central Rural, Station 56 Service Area	1		
NCR57 - North Central Rural, Station 57 Service Area	5		
NCR58 - North Central Rural, Station 58 Service Area	1		
APPARATUS: E56			
FCF AutoAid - Fresno County AutoAid	1		
NCKer - North Central Kerman	3		
NCR54 - North Central Rural, Station 54 Service Area	12		
NCR55 - North Central Rural, Station 55 Service Area	3		
NCR56 - North Central Rural, Station 56 Service Area	9		
NCR58 - North Central Rural, Station 58 Service Area	6		
APPARATUS: E57			
FFD AutoAid - Fresno City Auto/Mutal Aid	1		
Madera County - Madera County Fire	2		
NCBio - North Central Biola	6		
NCKer - North Central Kerman	9		
NCR54 - North Central Rural, Station 54 Service Area	5		
NCR55 - North Central Rural, Station 55 Service Area	1		
NCR56 - North Central Rural, Station 56 Service Area	1		
NCR57 - North Central Rural, Station 57 Service Area	17		
NCR58 - North Central Rural, Station 58 Service Area	11		





Page # 2 of 4

Only REVIEWED included.

ZONE	# INCIDENTS
APPARATUS: E58	
FFD AutoAid - Fresno City Auto/Mutal Aid	4
NC59 - North Central Metro, Station 59 Service Area	1
NCBio - North Central Biola	1
NCR54 - North Central Rural, Station 54 Service Area	11
NCR55 - North Central Rural, Station 55 Service Area	1
NCR56 - North Central Rural, Station 56 Service Area	3
NCR57 - North Central Rural, Station 57 Service Area	1
NCR58 - North Central Rural, Station 58 Service Area	49
APPARATUS: E59	
FFD AutoAid - Fresno City Auto/Mutal Aid	1
NC59 - North Central Metro, Station 59 Service Area	21
APPARATUS: E89	
FFD AutoAid - Fresno City Auto/Mutal Aid	1
NCR54 - North Central Rural, Station 54 Service Area	2
APPARATUS: E95	
NCR55 - North Central Rural, Station 55 Service Area	2
APPARATUS: FM55	
NCKer - North Central Kerman	1
NCR54 - North Central Rural, Station 54 Service Area	1
APPARATUS: P58	
NCR58 - North Central Rural, Station 58 Service Area	1
APPARATUS: T11	
NCR58 - North Central Rural, Station 58 Service Area	1
APPARATUS: T55	
FCF AutoAid - Fresno County AutoAid	1
NCKer - North Central Kerman	2
NCR57 - North Central Rural, Station 57 Service Area	1
NCR58 - North Central Rural, Station 58 Service Area	1
APPARATUS: TRN55	
NC59 - North Central Metro, Station 59 Service Area	1
NCR55 - North Central Rural, Station 55 Service Area	1
NCR58 - North Central Rural, Station 58 Service Area	2



Only REVIEWED included.

ZONE	<b># INCIDENTS</b>			
APPARATUS: WT55				
NCR54 - North Central Rural, Station 54 Service Area	4			
NCR55 - North Central Rural, Station 55 Service Area	4			
NCR57 - North Central Rural, Station 57 Service Area	1			
NCR58 - North Central Rural, Station 58 Service Area	2			
APPARATUS: WT56				
FFD AutoAid - Fresno City Auto/Mutal Aid	1			
NCR54 - North Central Rural, Station 54 Service Area	7			
NCR56 - North Central Rural, Station 56 Service Area	1			
NCR58 - North Central Rural, Station 58 Service Area	2			
APPARATUS: WT57				
FFD AutoAid - Fresno City Auto/Mutal Aid	1			
NCR54 - North Central Rural, Station 54 Service Area	13			
NCR55 - North Central Rural, Station 55 Service Area	2			
NCR56 - North Central Rural, Station 56 Service Area	1			
NCR58 - North Central Rural, Station 58 Service Area	11			
Total for All Apparatus :	546			



emergencyreporting.com Doc Id: 832 Page # 4 of 4

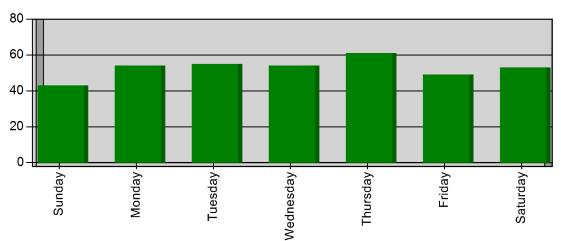
Kerman, CA

This report was generated on 9/3/2022 11:55:50 AM



#### Incidents by Day of the Week for Date Range

Start Date: 08/01/2022 | End Date: 09/01/2022



DAY OF THE WEEK	<b># INCIDENTS</b>		
Sunday	43		
Monday	54		
Tuesday	55		
Wednesday	54		
Thursday	61		
Friday	49		
Saturday	53		
TOTAL	369		



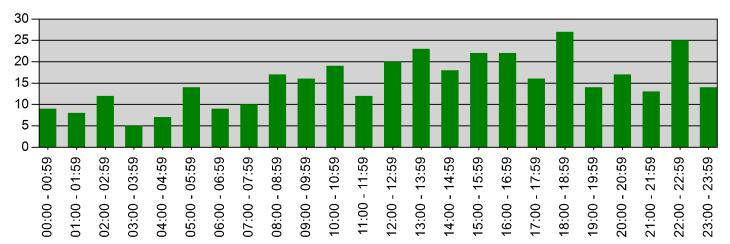
#### Kerman, CA

This report was generated on 9/3/2022 12:54:46 PM



#### Incidents by Hour for Date Range

Start Date: 08/01/2022 | End Date: 09/01/2022



HOUR	# of CALLS
00:00 - 00:59	9
01:00 - 01:59	8
02:00 - 02:59	12
03:00 - 03:59	5
04:00 - 04:59	7
05:00 - 05:59	14
06:00 - 06:59	9
07:00 - 07:59	10
08:00 - 08:59	17
09:00 - 09:59	16
10:00 - 10:59	19
11:00 - 11:59	12
12:00 - 12:59	20
13:00 - 13:59	23
14:00 - 14:59	18
15:00 - 15:59	22
16:00 - 16:59	22
17:00 - 17:59	16
18:00 - 18:59	27
19:00 - 19:59	14
20:00 - 20:59	17
21:00 - 21:59	13
22:00 - 22:59	25
23:00 - 23:59	14



Only REVIEWED incidents included

emergencyreporting.com Doc Id: 19 Page # 1 of 1

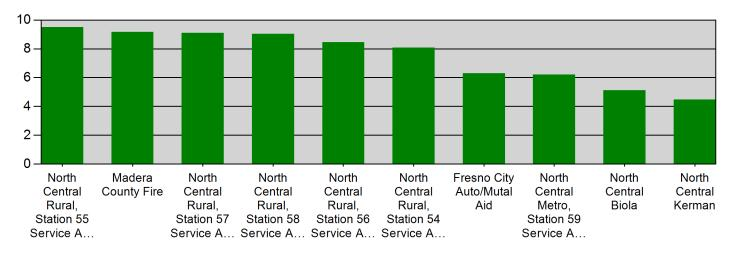
Kerman, CA

This report was generated on 9/3/2022 12:55:44 PM



Average Response Time per Zone for Date Range

Start Date: 08/01/2022 | End Date: 09/01/2022



Zone	AVERAGE RESPONSE TIME in minutes (Dispatch to Arrived)
NCR55 - North Central Rural, Station 55 Service Area	9:50
Madera County - Madera County Fire	9:16
NCR57 - North Central Rural, Station 57 Service Area	9:10
NCR58 - North Central Rural, Station 58 Service Area	9:04
NCR56 - North Central Rural, Station 56 Service Area	8:46
NCR54 - North Central Rural, Station 54 Service Area	8:08
FFD AutoAid - Fresno City Auto/Mutal Aid	6:29
NC59 - North Central Metro, Station 59 Service Area	6:21
NCBio - North Central Biola	5:13
NCKer - North Central Kerman	4:47

Page # 1 of 1

Kerman, CA

This report was generated on 9/3/2022 12:57:21 PM



#### Count of Overlapping Incidents for Date Range

Start Date: 08/01/2022 | End Date: 09/01/2022

# OVERLAPPING		% OVERLAPPING			TOTAL	
119		32.25			369	
OVERLAPPING INCIDENT DETAILS						
ALARM	CLEAR/C	ANCEL	INCIDENT #	INCIDENT TY	PE STATION	ZONE
3/3/2022			-	-		
8/3/2022 4:26:57 PM	8/3/2022 4:	39:19 PM	2022-2053360	173	NCR54	North Central Rural, Station 54 Service Area
8/3/2022 4:27:11 PM	8/3/2022 4:	38:53 PM	2022-2053359	311	NCKer	North Central Kerman
8/3/2022 10:38:55 PM	8/3/2022 11	:24:47 PM	2022-2053363	520	NCKer	North Central Kerman
8/3/2022 11:07:00 PM	8/3/2022 11	:52:25 PM	2022-2053364	131	NCR58	North Central Rural, Station 58 Service Area
3/4/2022				-		
8/4/2022 2:44:56 PM	8/4/2022 3:	29:00 PM	2022-2063376	500	NCKer	North Central Kerman
8/4/2022 3:06:41 PM	8/4/2022 3:	22:33 PM	2022-2063375	700	NCR58	North Central Rural, Station 58 Service Area
8/4/2022 8:23:20 PM	8/4/2022 8:	50:03 PM	2022-2063379	321	NCKer	North Central Kerman
8/4/2022 8:31:01 PM	8/4/2022 8:	32:52 PM	2022-2063378	611	NCKer	North Central Kerman
8/4/2022 8:45:51 PM	8/4/2022 9:00:18 PM		2022-2063380	311	NCR54	North Central Rural, Station 54 Service Area
8/5/2022						
8/5/2022 6:55:55 AM	8/5/2022 7:	11:29 AM	2022-2063386	744	NCR58	North Central Rural, Station 58 Service Area
8/5/2022 7:01:49 AM	8/5/2022 7:05:51 AM		2022-2063385	611	NCR54	North Central Rural, Station 54 Service Area
3/6/2022			-	-		
8/6/2022 10:24:30 AM	8/6/2022 11	:07:28 AM	2022-2063398	651	NCKer	North Central Kerman
8/6/2022 10:46:28 AM	8/6/2022 10	:55:40 AM	2022-2063397	611	NCKer	North Central Kerman
3/7/2022						
8/7/2022 5:58:52 PM	8/7/2022 6:11:38 PM		2022-2063408	321	NC59	North Central Metro, Station 59 Service Area
8/7/2022 6:01:37 PM	8/7/2022 6:06:45 PM		2022-2063407	745	NCR54	North Central Rural, Station 54 Service Area
3/8/2022						
8/8/2022 2:40:18 PM	8/8/2022 2:59:20 PM		2022-2063418	321	NCR55	North Central Rural, Station 55 Service Area
8/8/2022 2:52:15 PM	8/8/2022 2:59:56 PM		2022-2063419	611	NCBio	North Central Rural, Station 57 Service Area
3/9/2022			·		•	·
8/9/2022 2:11:07 AM	8/9/2022 2:52:41 AM		2022-2063425	323	NCR54	North Central Rural, Station 54 Service Area
8/9/2022 2:33:13 AM	8/9/2022 2:46:47 AM		2022-2063424	321	NCKer	North Central Kerman
8/9/2022 3:22:35 PM	8/9/2022 7:56:09 PM		2022-2063432	140	NCR58	North Central Rural, Station 58 Service Area

Percentage of incidents overlapping from total incidents in month, year. Compared incident time range as either Alarm to Cancel or Alarm to Clear for incidents that have either Cancel or Clear time recorded. Reviewed calls only. Group by date. Displays date, incident number, incident type (numeric only), zone, and station.



emergencyreporting.com Doc Id: 1120 Page # 1 of 5

	OVERLA		T DETAILS			
ALARM	CLEAR/CANCEL	INCIDENT #	INCIDENT TYPE	STATION	ZONE	
8/9/2022 3:51:01 PM	8/9/2022 4:12:41 PM	2022-2063428	322	NCKer	North Central Kerman	
8/9/2022 5:18:23 PM	8/9/2022 5:32:44 PM	2022-2063429	321	NC59	North Central Metro, Station 59 Service Area	
8/9/2022 5:57:50 PM	8/9/2022 6:17:37 PM	2022-2063430	321	NCR58	North Central Rural, Station 58 Service Area	
8/9/2022 7:14:21 PM	8/9/2022 7:18:35 PM	2022-2063431	611	NCR55	North Central Rural, Station 55 Service Area	
8/13/2022						
8/13/2022 1:27:49 AM	8/13/2022 2:27:48 AM	2022-2063467	321	NCR58	North Central Rural, Station 57 Service Area	
8/13/2022 2:12:25 AM	8/13/2022 2:24:17 AM	2022-2063466	321	NC59	North Central Metro, Station 59 Service Area	
8/13/2022 9:05:35 PM	8/13/2022 9:32:14 PM	2022-2063473	311	NCBio	North Central Biola	
8/13/2022 9:15:59 PM	8/13/2022 9:36:23 PM	2022-2063474	321	NC59	North Central Metro, Station 59 Service Area	
8/13/2022 11:26:03 PM	8/13/2022 11:34:12 PM	2022-2063475	311	NCR54	North Central Rural, Station 54 Service Area	
8/13/2022 11:26:43 PM	8/13/2022 11:42:42 PM	2022-2063476	321	NC59	North Central Metro, Station 59 Service Area	
8/13/2022 11:27:16 PM	8/14/2022 12:35:23 AM	2022-2063477	550	NCKer	North Central Kerman	
8/14/2022						
8/14/2022 1:03:11 PM	8/14/2022 1:13:15 PM	2022-2063481	311	NCR54	North Central Rural, Station 54 Service Area	
8/14/2022 1:03:19 PM	8/14/2022 1:26:27 PM	2022-2063482	322	NCR58	North Central Rural, Station 58 Service Area	
8/14/2022 1:43:36 PM	8/14/2022 2:23:01 PM	2022-2063483	131	NCR54	Fresno City Auto/Mutal Aid	
8/14/2022 2:19:13 PM	8/14/2022 2:21:44 PM	2022-2063484	611	NCR54	North Central Rural, Station 54 Service Area	
8/14/2022 6:36:39 PM	8/14/2022 8:32:26 PM	2022-2063488	111	NCR54	North Central Rural, Station 54 Service Area	
8/14/2022 7:51:19 PM	8/14/2022 8:02:02 PM	2022-2063486	151	NCR58	North Central Rural, Station 54 Service Area	
8/14/2022 8:11:05 PM	8/14/2022 8:23:19 PM	2022-2063487	321	NCKer	North Central Kerman	
8/14/2022 10:46:43 PM	8/15/2022 12:54:29 AM	2022-2063491	131	NCR54	North Central Rural, Station 54 Service Area	
8/14/2022 10:56:28 PM	8/14/2022 11:25:54 PM	2022-2063490	743	NC59	North Central Metro, Station 59 Service Area	
8/15/2022						
8/15/2022 12:51:02 AM	8/15/2022 12:53:37 AM	2022-2063492	611	NC59	North Central Metro, Station 59 Service Area	
8/15/2022 5:07:03 AM	8/15/2022 5:50:23 AM	2022-2063494	322	NCR54	North Central Rural, Station 54 Service Area	
8/15/2022 5:08:26 AM	8/15/2022 5:21:16 AM	2022-2063493	611	NCR58	North Central Rural, Station 54 Service Area	
8/15/2022 5:14:48 AM	8/15/2022 6:09:58 AM	2022-2063495	131	NCR58	North Central Rural, Station 56 Service Area	
8/16/2022		-				
8/16/2022 5:50:11 AM	8/16/2022 6:05:32 AM	2022-2063504	323	NCR58	North Central Rural, Station 58 Service Area	
8/16/2022 5:57:43 AM	8/16/2022 6:56:54 AM	2022-2063505	445	NCR55	North Central Rural, Station 55 Service Area	
8/16/2022 12:38:13 PM	8/16/2022 12:53:50 PM	2022-2063508	321	NCR56	North Central Rural, Station 56 Service Area	
8/16/2022 12:43:51 PM	8/16/2022 12:47:40 PM	2022-2063509	611	NC59	Fresno City Auto/Mutal Aid	



emergencyreporting.com Doc Id: 1120 Page # 2 of 5

	OVERLA	PPING INCIDEN	<b>F DETAILS</b>		
ALARM	CLEAR/CANCEL	INCIDENT #	INCIDENT TYPE	STATION	ZONE
8/16/2022 4:39:42 PM	8/16/2022 4:57:28 PM	2022-2063510	324	NC59	North Central Metro, Station 59 Service Area
8/16/2022 4:56:25 PM	8/16/2022 5:07:10 PM	2022-2063511	321	NCR58	North Central Rural, Station 58 Service Area
8/16/2022 6:38:19 PM	8/16/2022 6:51:23 PM	2022-2063513	311	NCR54	North Central Rural, Station 54 Service Area
8/16/2022 6:41:49 PM	8/16/2022 6:44:59 PM	2022-2063512	611	NCBio	North Central Rural, Station 57 Service Area
8/17/2022					
8/17/2022 2:19:46 PM	8/17/2022 2:31:14 PM	2022-2063522	321	NCKer	North Central Kerman
8/17/2022 2:24:39 PM	8/17/2022 2:58:10 PM	2022-2063523	321	NCKer	North Central Kerman
8/18/2022					
8/18/2022 1:44:17 PM	8/18/2022 1:53:13 PM	2022-2063530	311	NC59	North Central Metro, Station 59 Service Area
8/18/2022 1:47:19 PM	8/18/2022 1:52:16 PM	2022-2063531	611	NCKer	North Central Kerman
8/19/2022					
8/19/2022 9:11:09 AM	8/19/2022 9:12:46 AM	2022-2063538	611	NCR58	North Central Rural, Station 58 Service Area
8/19/2022 9:11:09 AM	8/19/2022 9:22:44 AM	2022-2063539	311	NCR58	North Central Rural, Station 58 Service Area
8/20/2022					
8/20/2022 10:50:07 AM	8/20/2022 10:52:01 AM	2022-2063544	611	NC59	North Central Metro, Station 59 Service Area
8/20/2022 10:50:51 AM	8/20/2022 11:11:16 AM	2022-2063546	311	NCR54	North Central Rural, Station 54 Service Area
8/20/2022 10:55:40 AM	8/20/2022 11:03:35 AM	2022-2063545	611	NC59	North Central Metro, Station 59 Service Area
8/20/2022 8:33:56 PM	8/20/2022 8:59:51 PM	2022-2063553	321	NCBio	North Central Rural, Station 57 Service Area
8/20/2022 8:33:56 PM	8/20/2022 9:18:53 PM	2022-2063554	311	NCBio	North Central Rural, Station 57 Service Area
8/20/2022 9:16:01 PM	8/21/2022 12:27:05 AM	2022-2063558	111	NCR55	North Central Rural, Station 55 Service Area
8/20/2022 10:13:24 PM	8/20/2022 10:41:57 PM	2022-2063555	321	NCR58	North Central Rural, Station 58 Service Area
8/20/2022 11:57:58 PM	8/21/2022 12:09:09 AM	2022-2063556	550	NCKer	North Central Kerman
8/21/2022					
8/21/2022 12:16:04 AM	8/21/2022 12:17:24 AM	2022-2063557	320	NCKer	North Central Kerman
8/21/2022 1:40:47 PM	8/21/2022 2:09:10 PM	2022-2063564	745	NCKer	North Central Kerman
8/21/2022 1:48:02 PM	8/21/2022 1:54:55 PM	2022-2063563	321	NC59	North Central Metro, Station 59 Service Area
8/21/2022 4:01:13 PM	8/21/2022 4:24:30 PM	2022-2063565	100	NC59	North Central Metro, Station 59 Service Area
8/21/2022 4:13:57 PM	8/21/2022 6:20:54 PM	2022-2063566	363	NCBio	North Central Rural, Station 57 Service Area
8/22/2022					
8/22/2022 2:39:06 PM	8/22/2022 3:01:19 PM	2022-2063573	736	NCKer	North Central Kerman
8/22/2022 2:46:06 PM	8/22/2022 3:06:15 PM	2022-2063586	322	NCBio	Madera County Fire
8/22/2022 3:02:07 PM	8/22/2022 3:25:53 PM	2022-2063574	321	NCBio	North Central Rural, Station 57 Service Area
8/22/2022 3:16:15 PM	8/22/2022 3:31:01 PM	2022-2063575	322	NCR54	North Central Rural, Station 54 Service Area
8/22/2022 3:30:35 PM	8/22/2022 3:52:24 PM	2022-2063576	321	NCKer	North Central Kerman



emergencyreporting.com Doc Id: 1120 Page # 3 of 5

	OVERLA	PPING INCIDEN	TDETAILS		
ALARM	CLEAR/CANCEL	INCIDENT #	INCIDENT TYPE	STATION	ZONE
8/22/2022 5:31:42 PM	8/22/2022 8:33:38 PM	2022-2063578	111	NCR58	North Central Rural, Station 58 Service Area
8/22/2022 5:56:20 PM	8/22/2022 6:23:28 PM	2022-2063577	550	NCKer	North Central Kerman
8/23/2022					
8/23/2022 7:46:12 PM	8/23/2022 8:04:09 PM	2022-2063590	113	NC59	North Central Metro, Station 59 Service Area
8/23/2022 7:54:47 PM	8/23/2022 7:59:49 PM	2022-2063589	611	NC59	North Central Metro, Station 59 Service Area
8/24/2022					
8/24/2022 3:07:41 PM	8/24/2022 3:15:04 PM	2022-2063598	611	NCR54	North Central Rural, Station 54 Service Area
8/24/2022 3:09:31 PM	8/24/2022 3:15:31 PM	2022-2063599	611	NC59	North Central Metro, Station 59 Service Area
8/25/2022					
8/25/2022 12:30:00 AM	8/25/2022 1:15:57 AM	2022-2063603	321	NCR55	North Central Rural, Station 55 Service Area
8/25/2022 12:57:07 AM	8/25/2022 1:19:44 AM	2022-2063604	622	NCR54	North Central Rural, Station 54 Service Area
8/26/2022					
8/26/2022 5:31:17 AM	8/26/2022 5:59:11 AM	2022-2063613	324	NCR56	North Central Rural, Station 56 Service Area
8/26/2022 5:53:41 AM	8/26/2022 6:11:01 AM	2022-2063614	140	NCR58	North Central Rural, Station 54 Service Area
8/26/2022 8:46:36 AM	8/26/2022 9:03:00 AM	2022-2063617	321	NC59	North Central Metro, Station 59 Service Area
8/26/2022 8:53:00 AM	8/26/2022 8:54:00 AM	2022-2063616	611	NC59	North Central Metro, Station 59 Service Area
8/26/2022 5:00:28 PM	8/26/2022 5:26:22 PM	2022-2063624	611	NC59	North Central Metro, Station 59 Service Area
8/26/2022 5:08:16 PM	8/26/2022 5:23:18 PM	2022-2063625	321	NCKer	North Central Kerman
8/26/2022 5:15:32 PM	8/26/2022 5:44:07 PM	2022-2063626	321	NCR58	North Central Rural, Station 58 Service Area
8/26/2022 8:59:59 PM	8/26/2022 9:16:33 PM	2022-2063628	321	NCR55	North Central Rural, Station 55 Service Area
8/26/2022 9:13:16 PM	8/26/2022 9:32:45 PM	2022-2063629	321	NCKer	North Central Kerman
8/27/2022					
8/27/2022 10:48:00 AM	8/27/2022 11:07:27 AM	2022-2063636	311	NCR54	North Central Rural, Station 54 Service Area
8/27/2022 11:05:43 AM	8/27/2022 11:17:18 AM	2022-2063637	622	NCR54	North Central Rural, Station 54 Service Area
8/27/2022 5:45:49 PM	8/27/2022 7:06:44 PM	2022-2063645	356	NCR58	North Central Rural, Station 58 Service Area
8/27/2022 6:22:34 PM	8/27/2022 6:33:54 PM	2022-2063643	550	NC59	North Central Metro, Station 59 Service Area
8/27/2022 6:28:38 PM	8/27/2022 6:31:40 PM	2022-2063642	611	NCBio	North Central Rural, Station 57 Service Area
8/27/2022 6:38:46 PM	8/27/2022 6:52:44 PM	2022-2063644	321	NCBio	North Central Rural, Station 58 Service Area
8/27/2022 8:53:32 PM	8/27/2022 9:40:35 PM	2022-2063647	311	NCR54	North Central Rural, Station 54 Service Area
8/27/2022 8:55:54 PM	8/27/2022 8:57:09 PM	2022-2063646	611	NCR58	North Central Rural, Station 58 Service Area
8/28/2022					
8/28/2022 10:25:07 PM	8/28/2022 10:35:14 PM	2022-2063653	321	NCKer	North Central Kerman



emergencyreporting.com Doc Id: 1120 Page # 4 of 5

	OVERLA	PPING INCIDEN	T DETAILS		
ALARM	CLEAR/CANCEL	INCIDENT #	INCIDENT TYPE	STATION	ZONE
8/28/2022 10:30:03 PM	8/28/2022 10:57:52 PM	2022-2063655	321	NCKer	North Central Kerman
8/28/2022 10:32:09 PM	8/28/2022 10:46:01 PM	2022-2063654	160	NCR55	North Central Rural, Station 55 Service Area
8/29/2022					
8/29/2022 4:49:53 AM	8/29/2022 5:06:15 AM	2022-2063657	321	NCR58	North Central Rural, Station 58 Service Area
8/29/2022 5:05:22 AM	8/29/2022 5:41:49 AM	2022-2063659	140	NCR58	North Central Rural, Station 58 Service Area
8/29/2022 5:08:15 AM	8/29/2022 5:41:19 AM	2022-2063658	140	NCR58	North Central Rural, Station 58 Service Area
8/29/2022 11:39:21 AM	8/29/2022 1:38:18 PM	2022-2063663	142	NC59	North Central Metro, Station 59 Service Area
8/29/2022 12:06:27 PM	8/29/2022 12:42:17 PM	2022-2063662	733	NCR58	North Central Rural, Station 58 Service Area
8/29/2022 7:10:53 PM	8/29/2022 7:45:06 PM	2022-2063666	324	NCR55	North Central Rural, Station 55 Service Area
8/29/2022 7:39:00 PM	8/29/2022 7:59:54 PM	2022-2063667	321	NCKer	North Central Kerman
8/29/2022 7:46:24 PM	8/29/2022 8:08:58 PM	2022-2063668	651	NCR58	North Central Rural, Station 58 Service Area
8/30/2022					
8/30/2022 4:04:48 AM	8/30/2022 4:28:20 AM	2022-2063673	140	NCR58	North Central Rural, Station 58 Service Area
8/30/2022 4:18:39 AM	8/30/2022 4:30:42 AM	2022-2063674	140	NCR56	North Central Rural, Station 56 Service Area
8/30/2022 10:05:25 AM	8/30/2022 10:27:27 AM	2022-2063676	740	NCR54	North Central Rural, Station 54 Service Area
8/30/2022 10:26:04 AM	8/30/2022 10:36:40 AM	2022-2063677	321	NCKer	North Central Kerman
8/31/2022					
8/31/2022 3:08:09 PM	8/31/2022 3:22:56 PM	2022-2063688	444	NCR55	North Central Rural, Station 55 Service Area
8/31/2022 3:11:20 PM	8/31/2022 3:19:32 PM	2022-2063687	331	NCBio	North Central Biola
8/31/2022 3:19:38 PM	8/31/2022 3:30:30 PM	2022-2063689	321	NCKer	North Central Kerman



emergencyreporting.com Doc Id: 1120 Page # 5 of 5

Kerman, CA

This report was generated on 9/3/2022 1:04:05 PM



#### Count of Overlapping Incidents for Station for Date Range (In Service Time Used)

Incident Status(s): All Incident Statuses | Station(s): NCKer | Start Date: 08/01/2022 | End Date: 09/01/2022

OVERLAPPING COUNT	PERCENT OVERLAPPING	TOTAL
8	9.41 %	85

OVERLAPPING INCIDENT DETAILS (ALARM TO IN SERVICE)								
ALARM	IN SERVICE	INCIDENT NUMBER	INCIDENT TYPE	ZONE				
8/4/2022								
8/4/2022 8:31:01 PM	8/4/2022 8:32:52 PM	2022-2063378	611	North Central Kerman				
8/4/2022 8:23:20 PM	8/4/2022 8:50:03 PM	2022-2063379	321	North Central Kerman				
8/6/2022								
8/6/2022 10:46:28 AM	8/6/2022 10:55:40 AM	2022-2063397	611	North Central Kerman				
8/6/2022 10:24:30 AM	8/6/2022 11:07:28 AM	2022-2063398	651	North Central Kerman				
8/17/2022								
8/17/2022 2:19:46 PM	8/17/2022 2:31:14 PM	2022-2063522	321	North Central Kerman				
8/17/2022 2:24:39 PM	8/17/2022 2:58:10 PM	2022-2063523	321	North Central Kerman				
8/28/2022								
8/28/2022 10:25:07 PM	8/28/2022 10:35:14 PM	2022-2063653	321	North Central Kerman				
8/28/2022 10:30:03 PM	8/28/2022 10:57:52 PM	2022-2063655	321	North Central Kerman				

Incident time range is difference between 'Alarm' and 'In Service' time stamps (both must be present). If multiple apparatus respond, 'In Service' taken from final apparatus to leave. Results grouped by date.



Kerman, CA

This report was generated on 9/3/2022 1:04:31 PM



#### Count of Overlapping Incidents for Station for Date Range (In Service Time Used)

Incident Status(s): All Incident Statuses | Station(s): NCR58 | Start Date: 08/01/2022 | End Date: 09/01/2022

OVERLAPPING COUNT	PERCENT OVERLAPPING	TOTAL
9	14.52 %	62

ALARM	IN SERVICE	INCIDENT NUMBER	INCIDENT TYPE	ZONE
				ZUNL
8/9/2022				
8/9/2022 5:57:50 PM	8/9/2022 6:17:37 PM	2022-2063430	321	North Central Rural, Station 58 Service Area
8/9/2022 3:22:35 PM	8/9/2022 7:56:09 PM	2022-2063432	140	North Central Rural, Station 58 Service Area
8/15/2022				
8/15/2022 5:08:26 AM	8/15/2022 5:21:16 AM	2022-2063493	611	North Central Rural, Station 54 Service Area
8/15/2022 5:14:48 AM	8/15/2022 6:09:58 AM	2022-2063495	131	North Central Rural, Station 56 Service Area
8/19/2022				
8/19/2022 9:11:09 AM	8/19/2022 9:12:46 AM	2022-2063538	611	North Central Rural, Station 58 Service Area
8/19/2022 9:11:09 AM	8/19/2022 9:22:44 AM	2022-2063539	311	North Central Rural, Station 58 Service Area
8/29/2022				
8/29/2022 4:49:53 AM	8/29/2022 5:06:15 AM	2022-2063657	321	North Central Rural, Station 58 Service Area
8/29/2022 5:08:15 AM	8/29/2022 5:41:19 AM	2022-2063658	140	North Central Rural, Station 58 Service Area
8/29/2022 5:05:22 AM	8/29/2022 5:41:49 AM	2022-2063659	140	North Central Rural, Station 58 Service Area

Incident time range is difference between 'Alarm' and 'In Service' time stamps (both must be present). If multiple apparatus respond, 'In Service' taken from final apparatus to leave. Results grouped by date.



Kerman, CA

This report was generated on 9/3/2022 1:00:04 PM

#### Mutual or Automatic Aid Given by FDID for Incident Type for Date Range

Incident Type(s): All Incident Types | Start Date: 08/01/2022 | End Date: 09/01/2022

INCIDENT NUMBER	INCIDENT DATE	LOCATION	AID TYPE	INCIDENT TYPE			
DID: 00FRN							
2022-2063656	08/29/2022	2653 N BLYTHE AVE	Automatic aid given	322 - Motor vehicle accident with injuries			
Count of Calls for FDID 00	FRN: 1						
DID: 10030 - Fresno (	City Fire						
2022-2063455	08/11/2022	W Bullard AVE	Mutual aid given	322 - Motor vehicle accident with injuries			
2022-2063483	08/14/2022	2641 W Belmont AVE	Mutual aid given	131 - Passenger vehicle fire			
2022-2063510	08/16/2022	W Barstow AVE	Mutual aid given	324 - Motor vehicle accident with no injuries.			
2022-2063521	08/16/2022	702 W Shaw	Mutual aid given	324 - Motor vehicle accident with no injuries.			
Count of Calls for FDID 10	030 - Fresno City Fi	re : 4					
DID: 10032 - Fresno (	County- 10032						
2022-2053369	08/03/2022	W Lincoln AVE	Automatic aid given	611 - Dispatched & cancelled en route			
2022-2063532	08/18/2022	1425 W CHURCH AVE	Automatic aid given	322 - Motor vehicle accident with injuries			
Count of Calls for FDID 10	032 - Fresno Count	y- 10032 : 2					
DID: 20015 - Madera	County Fire						
2022-2063374	08/03/2022	21 RD	Mutual aid given	611 - Dispatched & cancelled en route			
Count of Calls for FDID 20015 - Madera County Fire : 1							
FDID: 20555							
2022-2063586	08/22/2022	145	Mutual aid given	322 - Motor vehicle accident with injuries			
Count of Calls for FDID 20	555: 1						





emergencyreporting.com Doc Id: 1616 Page # 1 of 1

Kerman, CA

This report was generated on 9/3/2022 12:58:52 PM

#### Mutual or Automatic Aid Received by FDID for Incident Type for Date Range

Incident Type(s): All Incident Types | Start Date: 08/01/2022 | End Date: 09/01/2022

INCIDENT	INCIDENT DATE	LOCATION	AID TYPE	INCIDENT TYPE						
FDID: 10030 - Tota	FDID: 10030 - Total Calls: 2									
2022-2063432	08/09/2022	N Bryan AVE	Mutual aid received	140 - Natural vegetation fire, other						
2022-2063645	08/27/2022	W Herndon AVE	Mutual aid received	356 - High-angle rescue						
FDID: 10032 - Tota	al Calls: 4									
2022-2063488	08/14/2022	1223 S VALENTINE AVE	Automatic aid received	111 - Building fire						
2022-2063558	08/20/2022	1205 N SHASTA AVE	Mutual aid received	111 - Building fire						
2022-2063478	08/14/2022	19855 W NORTH AVE	Automatic aid received	122 - Fire in motor home, camper, recreational vehicle						
2022-2063566	08/21/2022	5901 N MADERA AVE	Automatic aid received	363 - Swift water rescue						

Only Completed or Reviewed incidents included. Report pulls information from "Neighboring Agencies" in Administration module.



emergencyreporting.com Doc Id: 1754 Page # 1 of 1



Kerman, CA

This report was generated on 9/3/2022 12:58:08 PM

#### Losses for Date Range

Start Date: 08/01/2022 | End Date: 09/01/2022

	TOTAL INCIDE	INTS	TOTAL PROPERTY LOSS	TOTAL CONTENT LOSS	TOTAL LOSSES	AVERAGE LOSS	E	
	13		\$175,500.00	\$18,500.00	\$194,000.00	\$14,923.00	)	
INCIDENT NUMBER	DATE		Incident Type	PROPERTY LOSS	CONTENT	LOSS	TOTAL	% of Total
2022-2053364	08/03/2022		131 - Passenger vehicle fire	\$28,000.00	)	\$500.00	\$28,500.00	14.69%
2022-2063432	08/09/2022	14	40 - Natural vegetation fire, other	\$3,000.00	)	\$0.00	\$3,000.00	1.55%
2022-2063478	08/14/2022	12	22 - Fire in motor home, camper, recreational vehicle	\$15,000.00	)	\$5,000.00	\$20,000.00	10.31%
2022-2063488	08/14/2022		111 - Building fire	\$3,000.00	)	\$0.00	\$3,000.00	1.55%
2022-2063491	08/14/2022		131 - Passenger vehicle fire	\$10,000.00	)	\$0.00	\$10,000.00	5.15%
2022-2063495	08/15/2022		131 - Passenger vehicle fire	\$20,000.00	)	\$0.00	\$20,000.00	10.31%
2022-2063501	08/15/2022		131 - Passenger vehicle fire	\$3,500.00	)	\$1,000.00	\$4,500.00	2.32%
2022-2063558	08/20/2022		111 - Building fire	\$10,000.00	)	\$10,000.00	\$20,000.00	10.31%
2022-2063565	08/21/2022		100 - Fire, other	\$10,000.00	)	\$0.00	\$10,000.00	5.15%
2022-2063578	08/22/2022		111 - Building fire	\$40,000.00	)	\$2,000.00	\$42,000.00	21.65%
2022-2063592	08/23/2022	112 -	Fires in structure other than in a building	\$10,000.00	)	\$0.00	\$10,000.00	5.15%
2022-2063650	08/28/2022		131 - Passenger vehicle fire	\$10,000.00		\$0.00	\$10,000.00	5.15%
2022-2063682	08/30/2022		100 - Fire, other	\$13,000.00		\$0.00	\$13,000.00	6.70%



Detailed Breakdown by Incident Type						
INCIDENT TYPE	# INCIDENTS	% of TOTAL				
100 - Fire, other	3	0.81%				
111 - Building fire	3	0.81%				
112 - Fires in structure other than in a building	1	0.27%				
113 - Cooking fire, confined to container	1	0.27%				
118 - Trash or rubbish fire, contained	3	0.81%				
122 - Fire in motor home, camper, recreational vehicle	1	0.27%				
131 - Passenger vehicle fire	7	1.9%				
140 - Natural vegetation fire, other	10	2.71%				
142 - Brush or brush-and-grass mixture fire	2	0.54%				
151 - Outside rubbish, trash or waste fire	3	0.81%				
154 - Dumpster or other outside trash receptacle fire	1	0.27%				
160 - Special outside fire, other	6	1.63%				
173 - Cultivated trees or nursery stock fire	1	0.27%				
311 - Medical assist, assist EMS crew	40	10.84%				
320 - Emergency medical service, other	2	0.54%				
321 - EMS call, excluding vehicle accident with injury	105	28.46%				
322 - Motor vehicle accident with injuries	18	4.88%				
323 - Motor vehicle/pedestrian accident (MV Ped)	2	0.54%				
324 - Motor vehicle accident with no injuries.	12	3.25%				
331 - Lock-in (if lock out , use 511 )	1	0.27%				
352 - Extrication of victim(s) from vehicle	1	0.27%				
356 - High-angle rescue	1	0.27%				
363 - Swift water rescue	1					
420 - Toxic condition, other	1	0.27%				
440 - Electrical wiring/equipment problem, other	1					
444 - Power line down		0.27%				
445 - Arcing, shorted electrical equipment	2	0.54%				
500 - Service Call, other	2	0.54%				
510 - Service Call, other 511 - Lock-out	2	0.54%				
	1	0.27%				
520 - Water problem, other	1	0.27%				
550 - Public service assistance, other	7	1.9%				
551 - Assist police or other governmental agency	1	0.27%				
561 - Unauthorized burning	2	0.54%				
571 - Cover assignment, standby, moveup	1	0.27%				
600 - Good intent call, other	1	0.27%				
611 - Dispatched & cancelled en route	67	18.16%				
621 - Wrong location	1	0.27%				
622 - No incident found on arrival at dispatch address	9	2.44%				
651 - Smoke scare, odor of smoke	8	2.17%				
653 - Smoke from barbecue, tar kettle	1	0.27%				
671 - HazMat release investigation w/no HazMat	1	0.27%				
700 - False alarm or false call, other	8	2.17%				
731 - Sprinkler activation due to malfunction	1	0.27%				
733 - Smoke detector activation due to malfunction	1	0.27%				
735 - Alarm system sounded due to malfunction	5	1.36%				
736 - CO detector activation due to malfunction	3	0.81%				
740 - Unintentional transmission of alarm, other	2	0.54%				
743 - Smoke detector activation, no fire - unintentional	5	1.36%				
744 - Detector activation, no fire - unintentional	2	0.54%				
745 - Alarm system activation, no fire - unintentional	7	1.9%				
900 - Special type of incident, other	1	0.27%				
TOTAL INCID		100%				

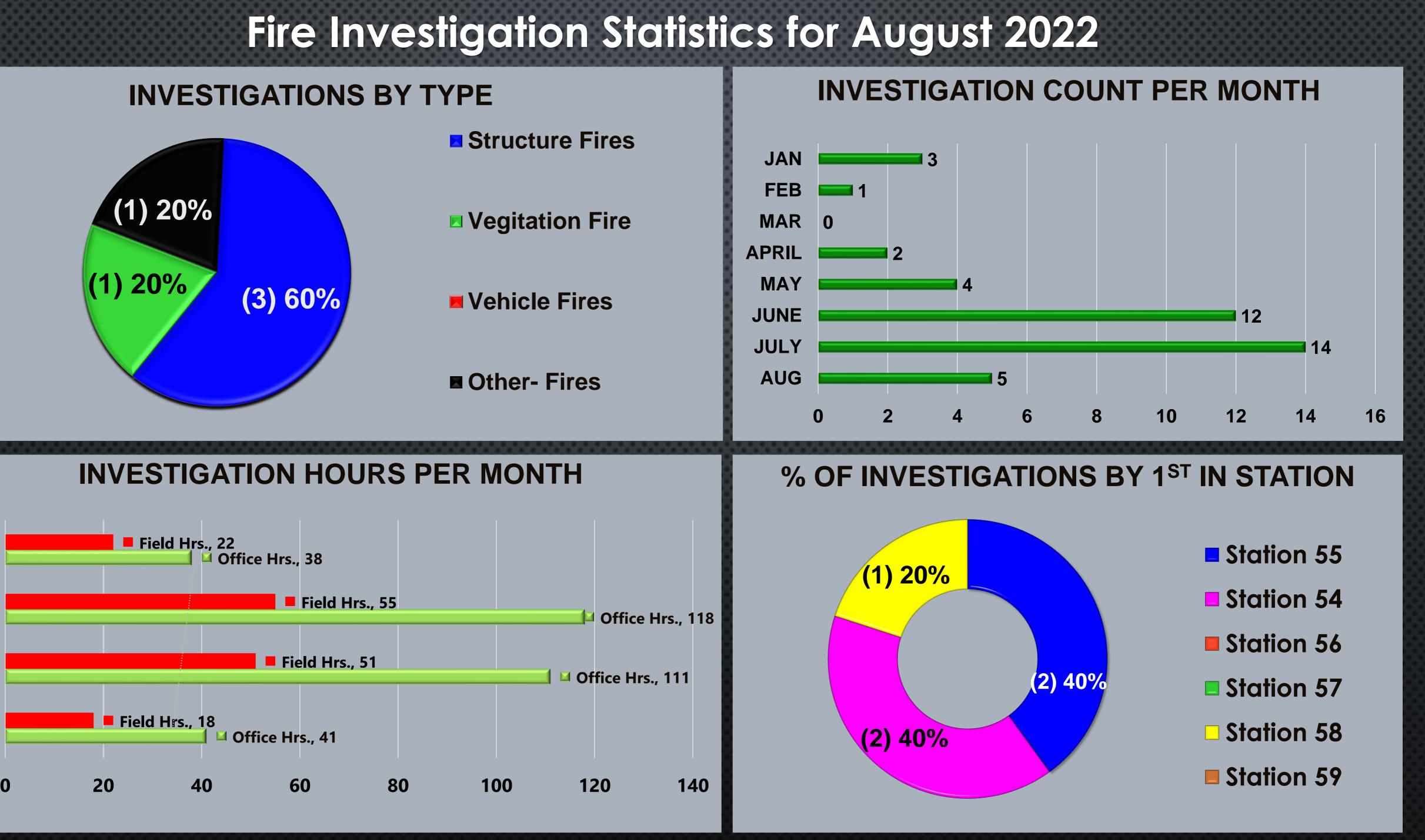
Only REVIEWED and/or LOCKED IMPORTED incidents are included. Summary results for a major incident type are not displayed if the count is zero.

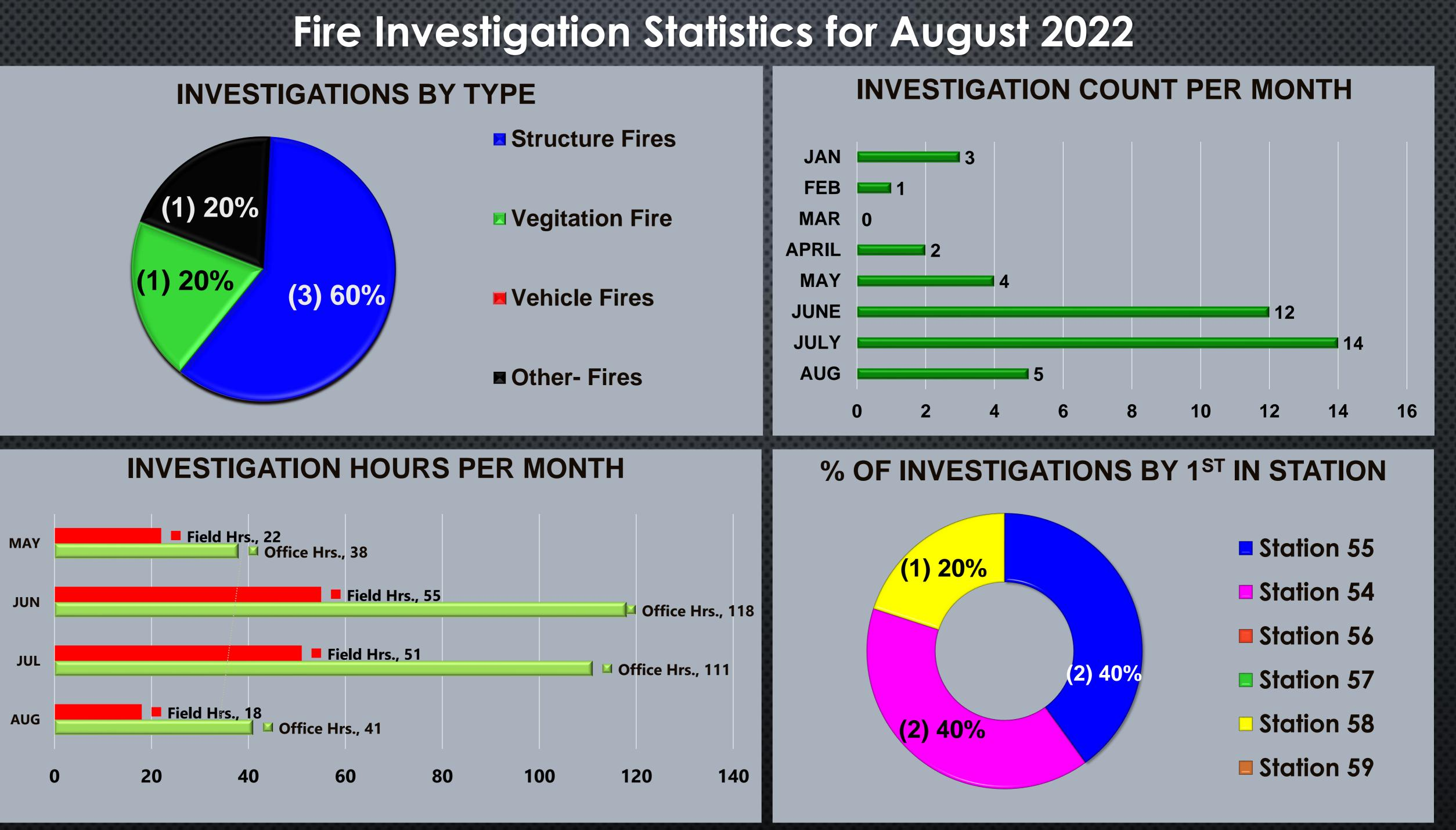


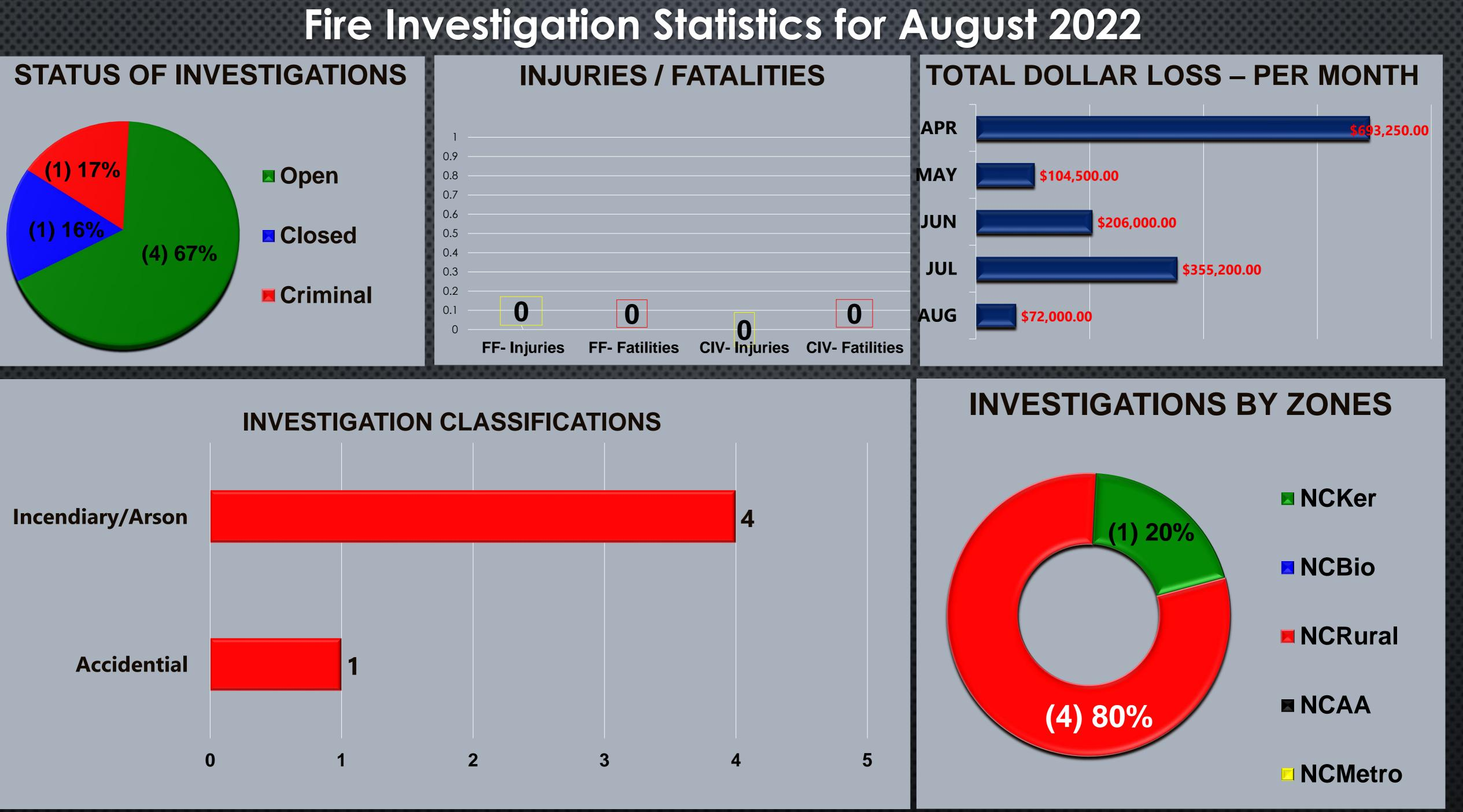
emergencyreporting.com Doc Id: 553 Page # 2 of 2

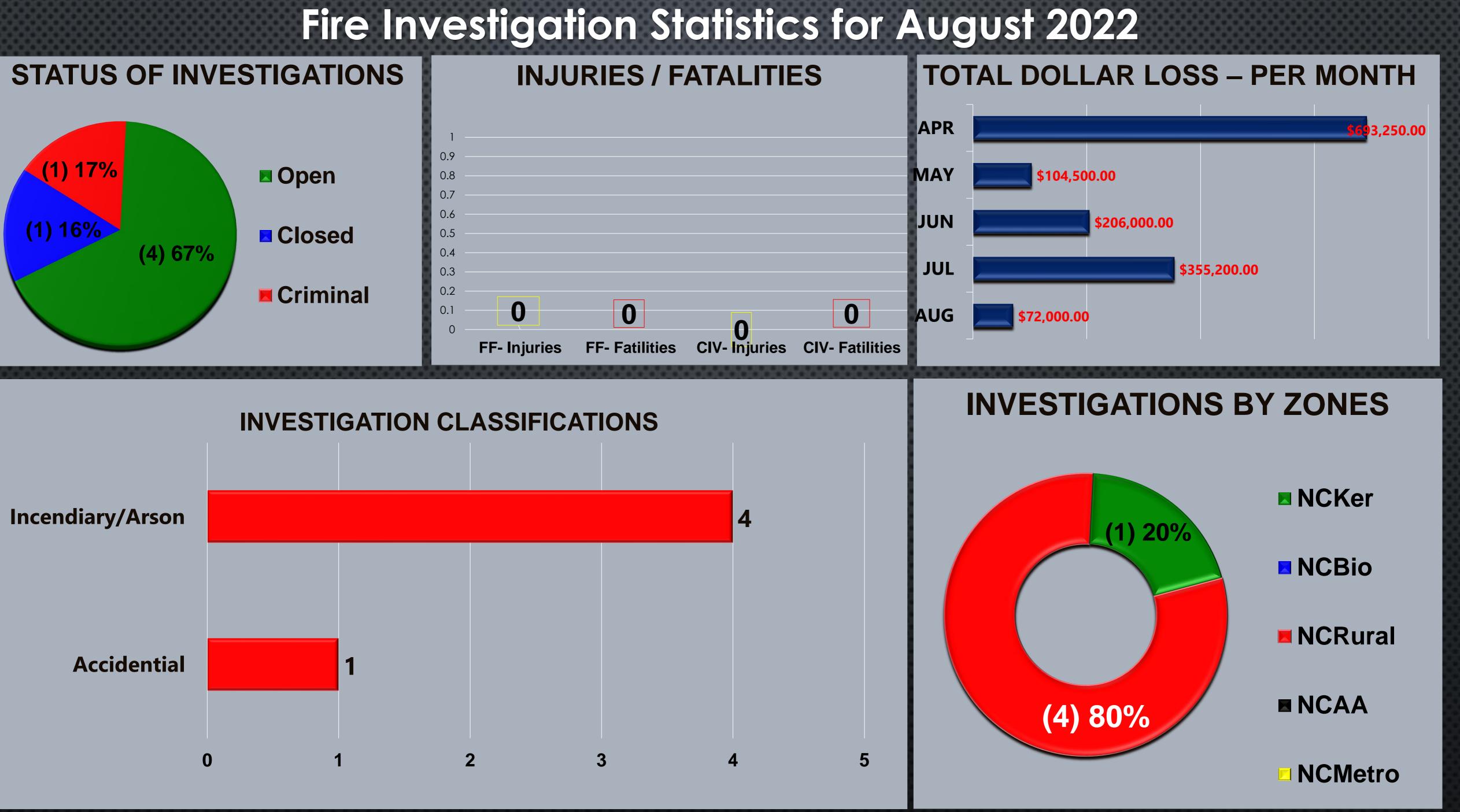
# Fire Investigation Division Statistics for August 2022 • Fire Investigations Fireworks Enforcement

ORT EST 1947 FIRE FIRE











Fire Chief: Timothy V. Henry, CFO, EFO

Fire Invest						
TYPE OF FIRE / INCIDENT	DATE OF	LOCATION OF INCIDENT	ZONE	INVST STATUS	INVST CLASS.	NOTES
Vegetation Fire	08/10/2022	Valentine & Dudley	NCRural	Open	Incondiary	Person set road side fire. Burned a tree, wooden fence
Structure Fire	08/14/2022	Olive & Brawley	NCRural	Open	Incendiary	Homeless camp
Structure Fire	08/20/2022	1205 N Shasta Ave	NCRural	Open	Incendiary	Homeless illegal occupied the home
Structure Fire	08/22/2022	5896 W Hampton Way	NCRural	Open	Incendiary	Unknown
FWX Investigation	08/24/2022	14655 W F Street (Kerman-Floyd Elm)	NCKer	Closed	Accidental	2 minors discharged illegal fireworks on campus
	05					



# Illegal Fireworks Enforcement August 2022

# WARNING LETTER / CITATIONS

**Citation Issued** 

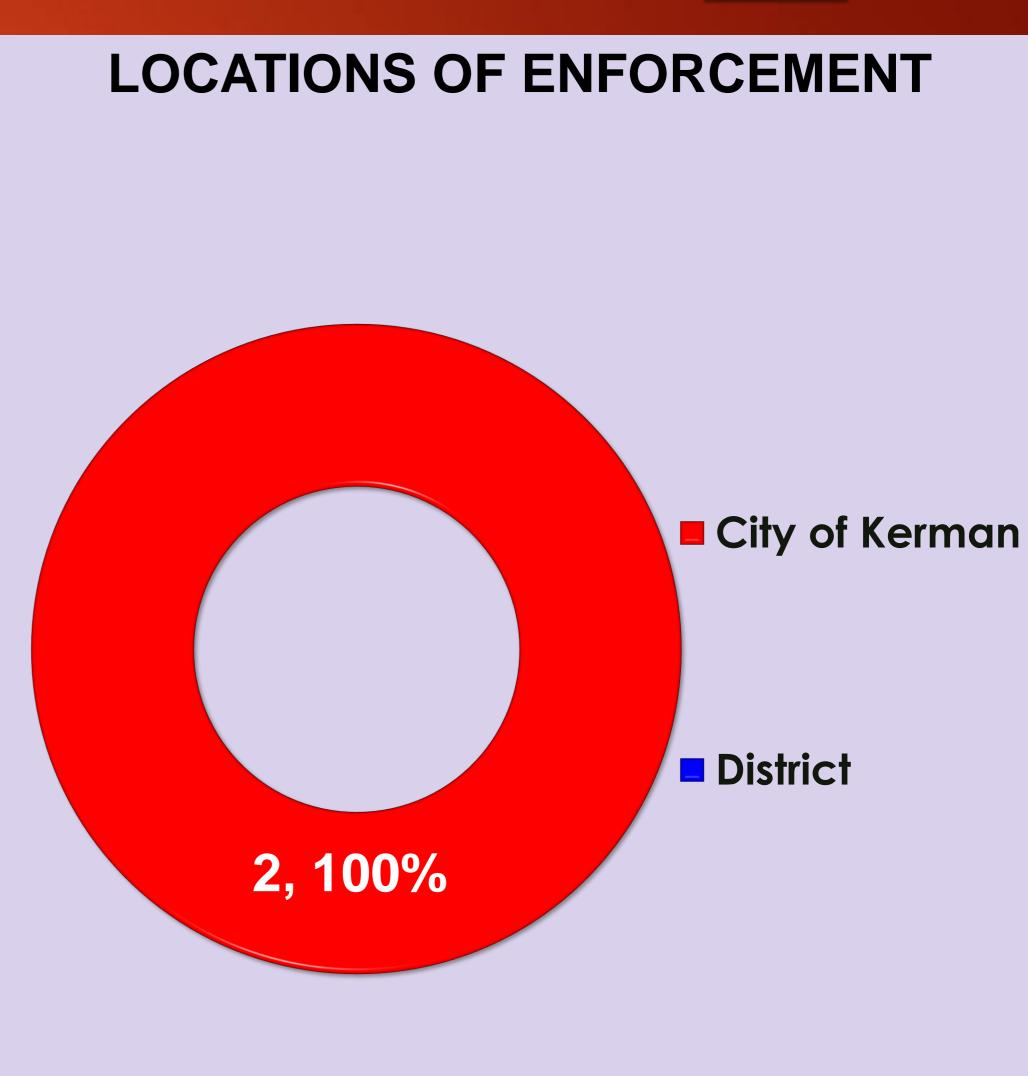
0.5

0

1

1.5

2



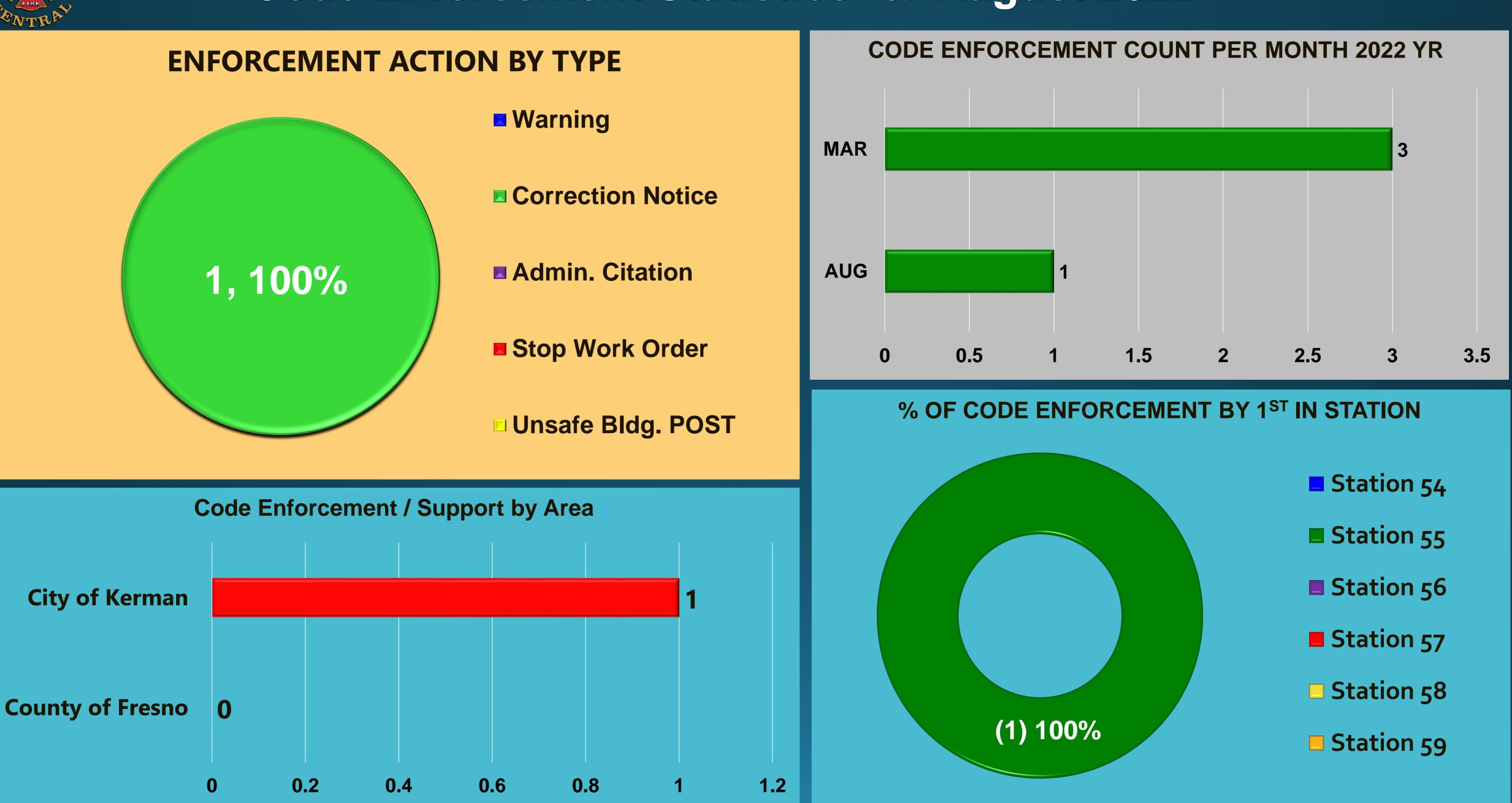


Fire Chief: Timothy V. Henry, CFO, EFO

Illegal Fireworks – Citations Issued						
Citation No.	Date of Citation	Incident No:	Violator's Name:	Violation Address	Bill to Address	Issuing Officer
1011	08/24/2022	22-2069556	Jovita RUIZ DE RAMIREZ Mother	<i>Kerman-Floyd Elementary</i> 14655 W "F" Street. Kerman, CA. 93611	15457 W "E" Street, Kerman, CA. 93630	FM55
1012	08/24/2022	22-2069556	Daniel CONTRERAS <i>Father</i>	<i>Kerman-Floyd Elementary</i> 14655 W "F" Street. Kerman, CA. 93611	14573 W "C" Street, Kerman, CA. 93630	FM55
TOTAL: Citation Issued						



# **Code Enforcement Statistics for August 2022**





Fire Chief: Timothy V. Henry, CFO, EFO

# **Code Violation / Code Enforcement**

Occupancy	Address	Date	Inspector	Action	Occupancy Type	Notes
APARTMENTS	15063 W San Joaquin AVE Kerman, CA 93630	08/10/2022	Mavrikis, George	Correction Notice Issued (1st)	R Occupancies (Hotels, Apartments, Day Cares) State Mandate	Apartment gutted, needs plans submitted to NCFD prior to construction. Fees & Cost Recovery Fees must be paid prior to final. Kerman Bldg. Code Enforcement & Kerman PD joint inspection.
TOTAL: Code Violations / Code Enforcement					01	


# Plans Submitted & Review New Construction Inspections Annual & Bi-Annual Inspections

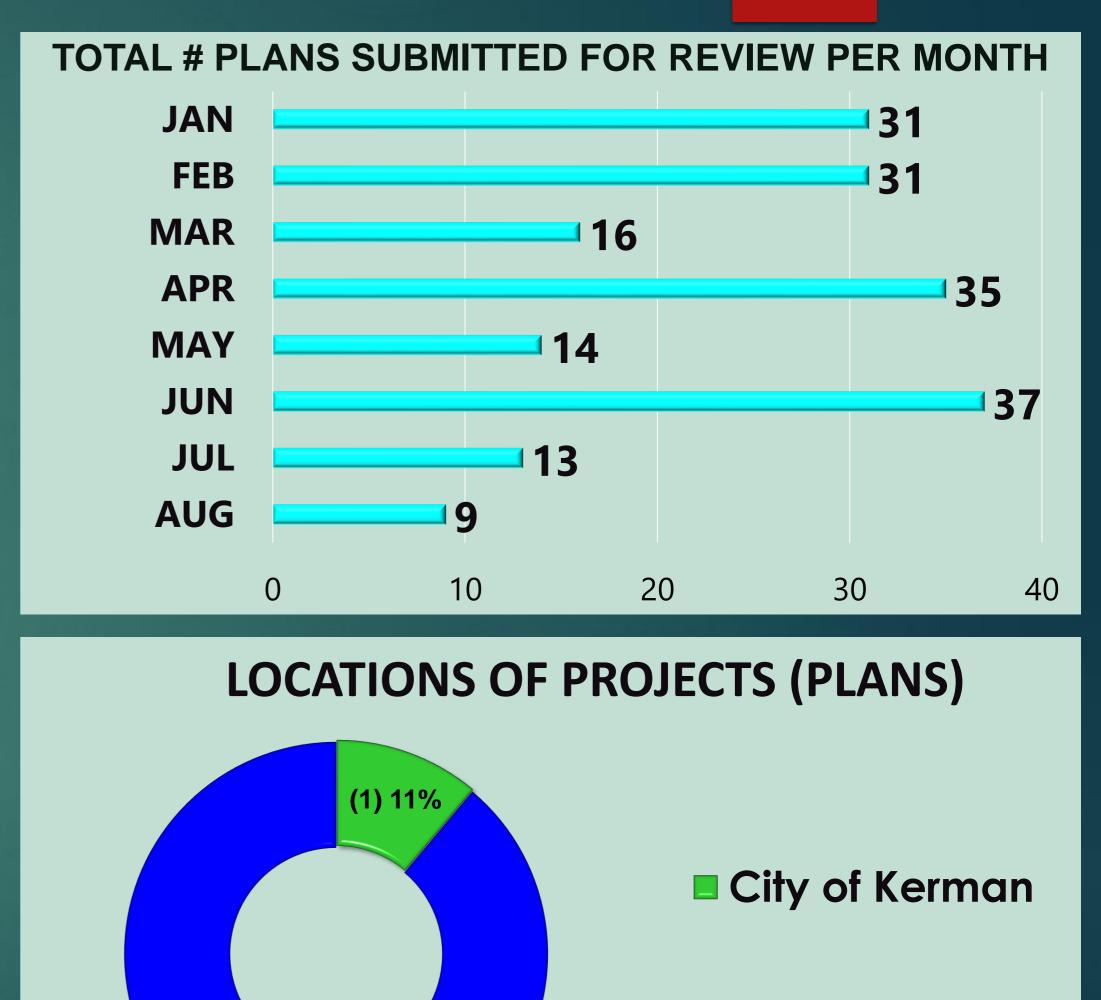


Fire Prevention Division **Statistics for August 2022** 



# Plan Submitted for Review Statistics for August 2022





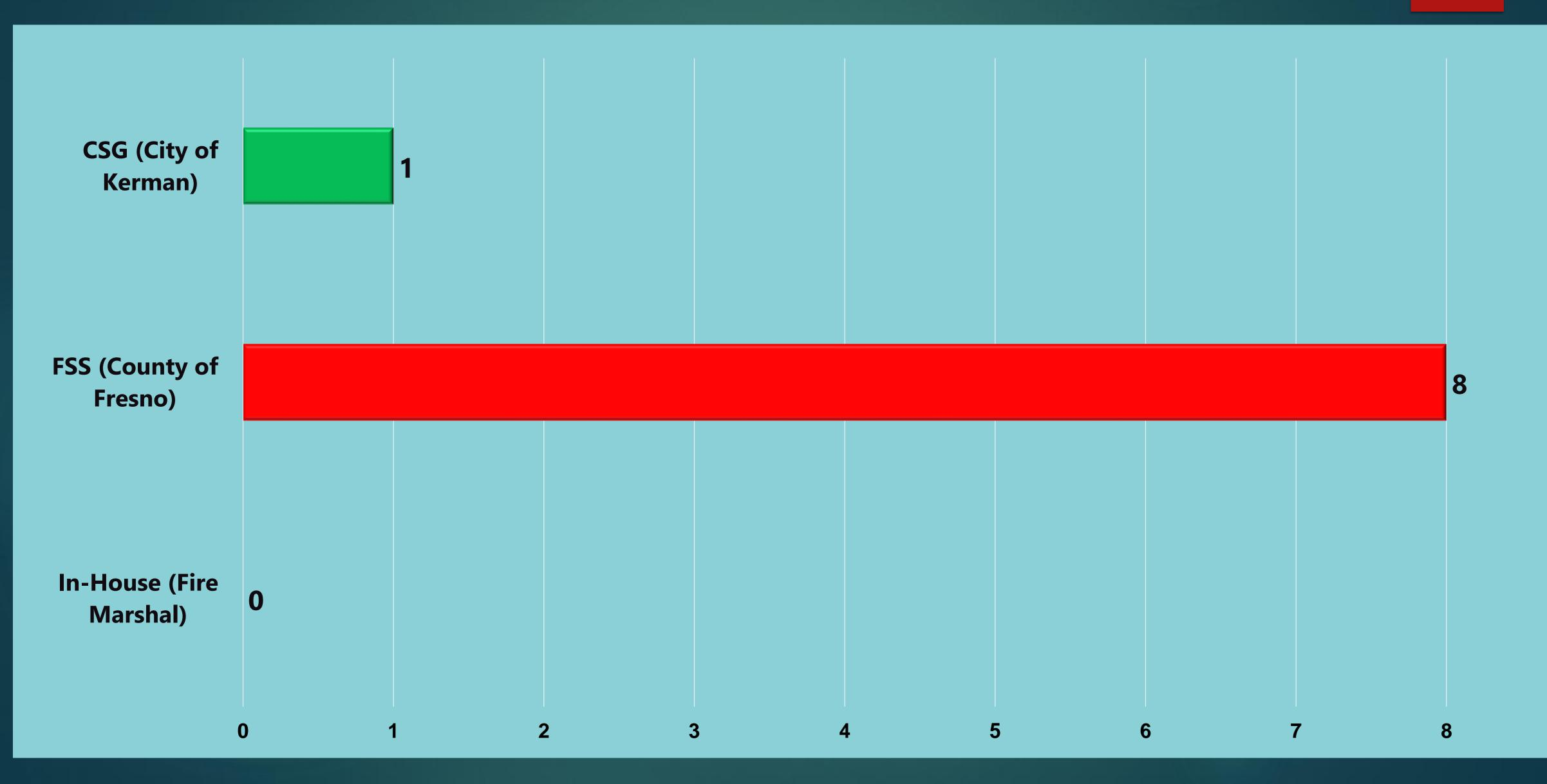
(8) 89%


3

District



# Plan Reviewed By Statistics for August 2022



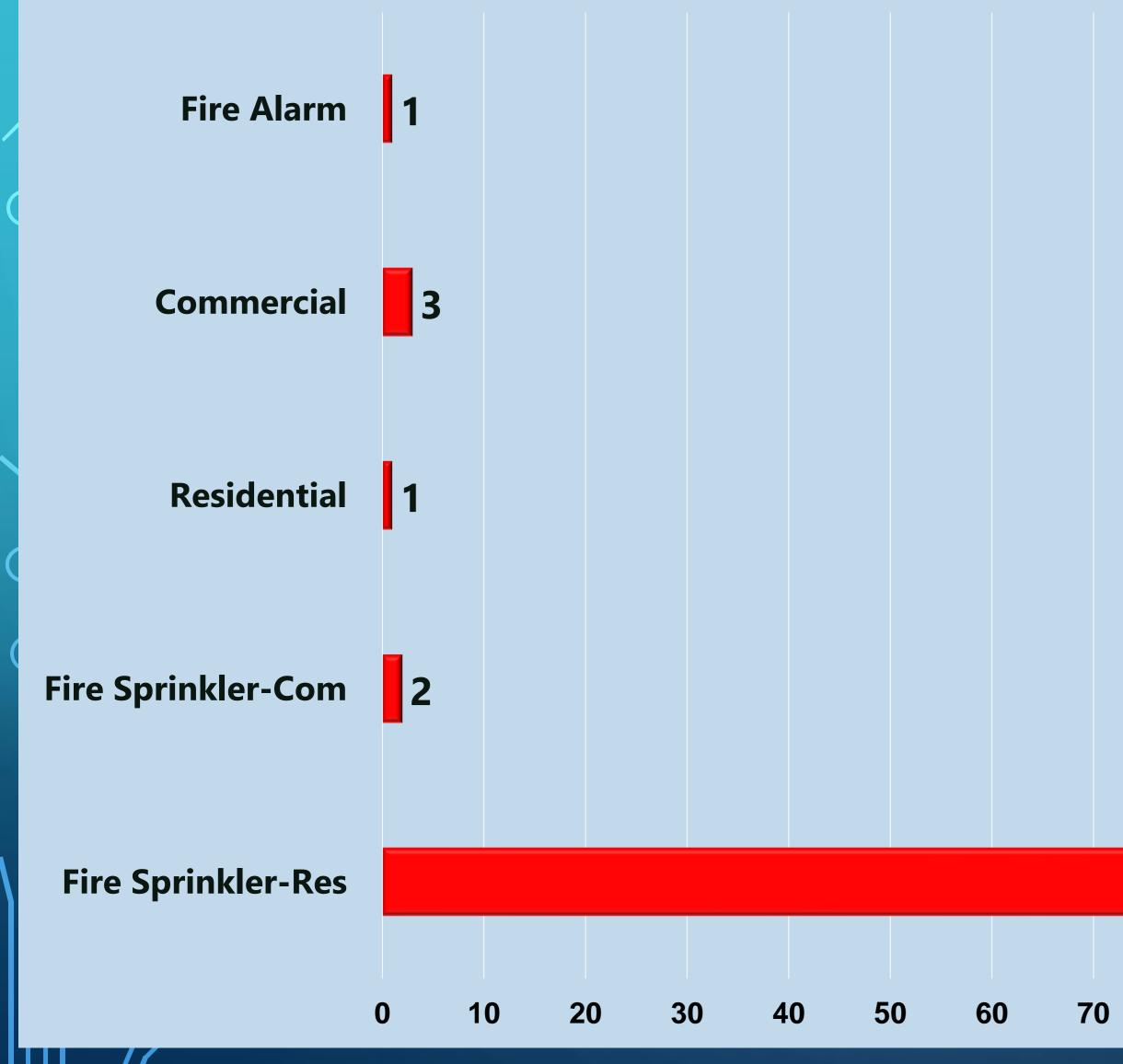


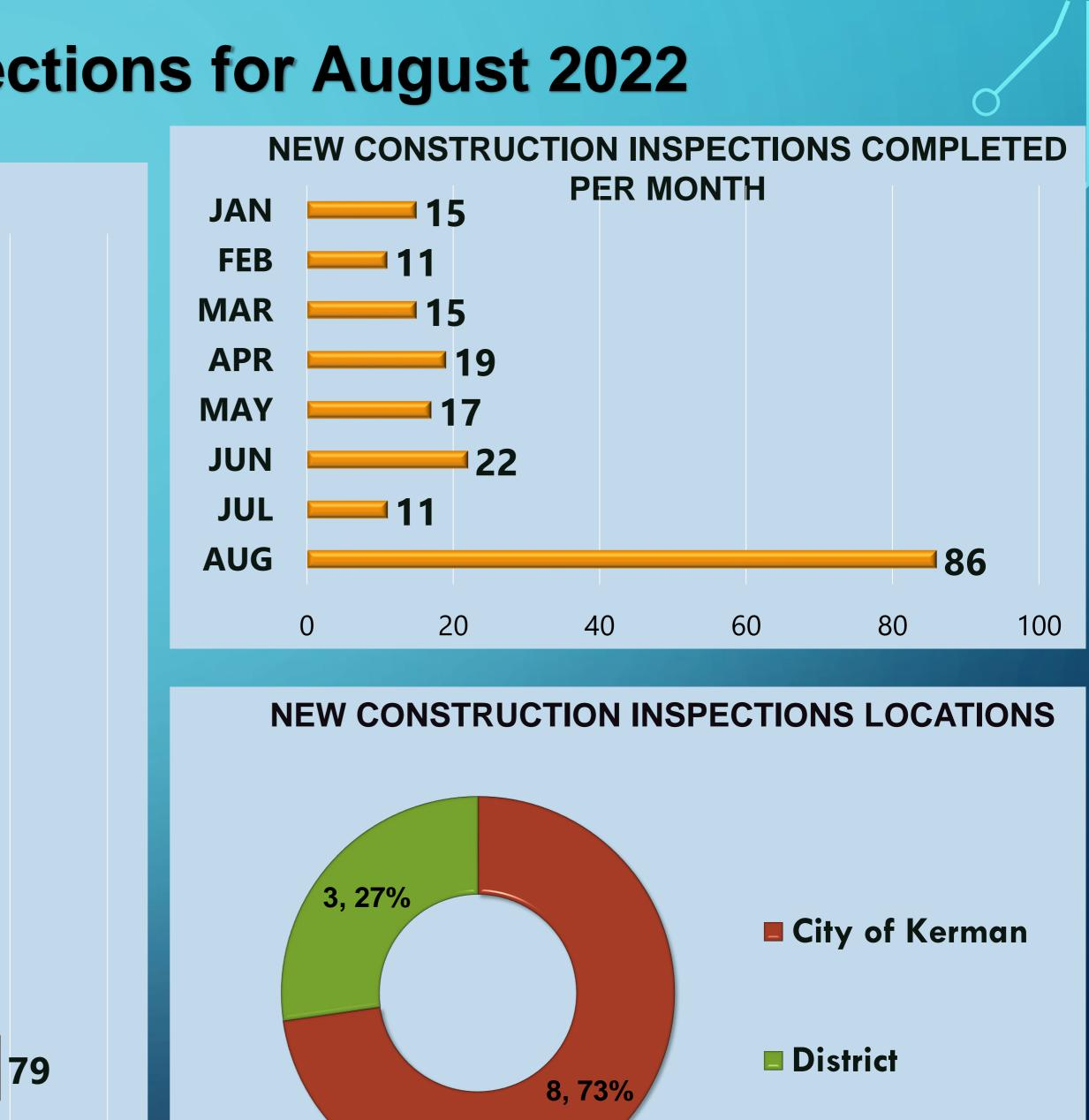
# **New Construction Inspections for August 2022**

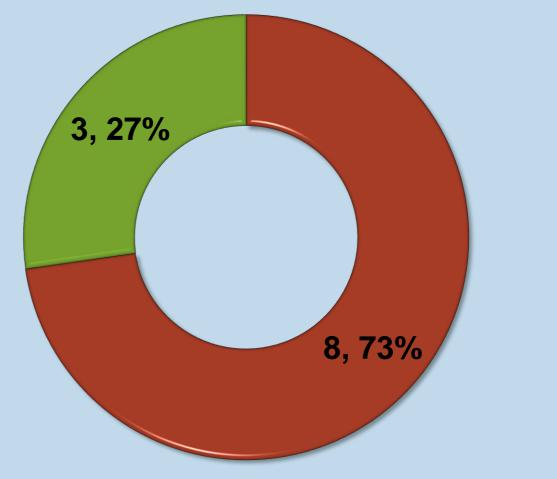
80

90

# **NEW CONSTRUCTION INSPECTIONS BY TYPE**









Fire Chief: Timothy V. Henry, CFO, EFO

Fire Ala						
Occupancy	Address	Date	Inspector	Action	Occupancy Type	Notes
Kerman Start Motel	566 S Madera AVE Kerman,	08/18/2022	Mavrikis, George	Final (CNST INSP)	R Occupancies (Hotels, Apartments, Day Cares) State Mandate	System Final
		01				



## Fire Sprinkler System - Commercial (NFPA13)

Occupancy	Address	Date	Inspector	Action	Occupancy Type	Notes
Kerman Star Motel	566 S Madera AVE Kerman, CA 93630	08/18/2022	Mavrikis, George	Correction Notice Issued (1st)	R Occupancies (Hotels, Apartments, Day Cares) State Mandate	FS Head missing in Rm 202 FS Head Missing in Rm 205
Kerman Star Motel	566 S Madera AVE Kerman, CA 93630	08/25/2022	Mavrikis, George	Final (CNST INSP)	R Occupancies (Hotels, Apartments, Day Cares) State Mandate	Missing FS Heads in Room 102 & 205 have been installed. NO FINAL for the Building Only Fire Sprinkler System
	1	02				



## Fire Sprinkler System – Residential (NFPA13D)

Occupancy	Address	Date	Inspector	Action	Occupancy Type	Notes
Single Family Residence	130 S McKenna AVE Kerman, CA 93630	08/09/2022	Mavrikis, George	Pending (CNST INSP)	R - Single Family Residence (Fire Sprinklered NFPA13D)	Pending Final
Single Family Residence	14196 W Gragnani AVE Kerman, CA 93630	08/09/2022	Mavrikis, George	Pending (CNST INSP)	R - Single Family Residence (Fire Sprinklered NFPA13D)	Pending Final
Single Family Residence	150 S McKenna AVE Kerman, CA 93630	08/09/2022	Mavrikis, George	Pending (CNST INSP)	R - Single Family Residence (Fire Sprinklered NFPA13D)	Pending Final
Single Family Residence	14206 W Gragnani AVE Kerman, CA 93630	08/09/2022	Mavrikis, George	Pending (CNST INSP)	R - Single Family Residence (Fire Sprinklered NFPA13D)	Pending Final



Single Family Residence	145 S McKenna AVE Kerman, CA 93630	08/09/2022	Mavrikis, George	Pending (CNST INSP)	R - Single Family Residence (Fire Sprinklered NFPA13D)	Pending Final
Single Family Residence	137 S McKenna AVE Kerman, CA 93630	08/09/2022	Mavrikis, George	Pending (CNST INSP)	R - Single Family Residence (Fire Sprinklered NFPA13D)	Pending Final
Single Family Residence	160 S McKenna AVE Kerman, CA 93630	08/09/2022	Mavrikis, George	Pending (CNST INSP)	R - Single Family Residence (Fire Sprinklered NFPA13D)	Pending Final
Single Family Residence	108 S Mckenna AVE Kerman, CA 93630	08/09/2022	Mavrikis, George	Pending (CNST INSP)	R - Single Family Residence (Fire Sprinklered NFPA13D)	Pending Final
Single Family Residence	118 S mckenna AVE kerman, CA 93630	08/09/2022	Mavrikis, George	Pending (CNST INSP)	R - Single Family Residence (Fire Sprinklered NFPA13D)	Pending Final



Single Family Residence	140 S McKenna AVE Kerman, CA 93630	08/09/2022	Mavrikis, George	Pending (CNST INSP)	R - Single Family Residence (Fire Sprinklered NFPA13D)	Pending Final
Single Family Residence	127 S McKenna AVE Kerman, CA 93630	08/09/2022	Mavrikis, George	Pending (CNST INSP)	R - Single Family Residence (Fire Sprinklered NFPA13D)	Pending Final
Villa Sorano - Crown Homes - Lot 70 - Plan 2194	86 N Almond AVE Kerman, CA 93630	08/10/2022	Mavrikis, George	Final (CNST INSP)	R - Single Family Residence (Fire Sprinklered NFPA13D)	Project Final
Villa Sorano - Crown Homes - Lot 71 - Plan 1677	74 N Almond AVE Kerman, CA 93630	08/10/2022	Mavrikis, George	Final (CNST INSP)	R - Single Family Residence (Fire Sprinklered NFPA13D)	Project Final
Villa Sorano - Crown Homes - Lot 73 - Plan 1677	50 N Almond AVE Kerman, CA 93630	08/10/2022	Mavrikis, George	Final (CNST INSP)	R - Single Family Residence (Fire Sprinklered NFPA13D)	Project Final



Villa Sorano - Crown Homes - Lot 72 - Plan 1777	62 N Almond AVE Kerman, CA 93630	08/10/2022	Mavrikis, George	Final (CNST INSP)	R - Single Family Residence (Fire Sprinklered NFPA13D)	Project Final
Villa Sorano - Crown Homes - Lot 74 - Plan 1576	15753 W Sapphire AVE Kerman, CA 93630	08/10/2022	Mavrikis, George	Final (CNST INSP)	R - Single Family Residence (Fire Sprinklered NFPA13D)	Project Final
Villa Sorano - Crown Homes - Lot 76 - Plan 1576	15771 W Sapphire AVE Kerman, CA 93630	08/10/2022	Mavrikis, George	Final (CNST INSP)	R - Single Family Residence (Fire Sprinklered NFPA13D)	Project Final
Villa Sorano - Crown Homes - Lot 75 - Plan 1677	15761 W Sapphire AVE Kerman, CA 93630	08/10/2022	Mavrikis, George	Final (CNST INSP)	R - Single Family Residence (Fire Sprinklered NFPA13D)	Project Final
Villa Sorano - Crown Homes - Lot 96 - Plan 1576	15780 W Sapphire AVE Kerman, CA 93630	08/10/2022	Mavrikis, George	Final (CNST INSP)	R - Single Family Residence (Fire Sprinklered NFPA13D)	Project Final



Villa Sorano - Crown Homes - Lot 12 - Plan 1677	15816 W Melody AVE Kerman, CA 93630	08/10/2022	Mavrikis, George	Final (CNST INSP)	R - Single Family Residence (Fire Sprinklered NFPA13D)	Project Final
Villa Sorano - Crown Homes - Lot 77 - Plan 1677	15779 W Sapphire AVE Kerman, CA 93630	08/11/2022	Mavrikis, George	Final (CNST INSP)	R - Single Family Residence (Fire Sprinklered NFPA13D)	Project Final
Villa Sorano - Crown Homes - Lot 78 - Plan 1576	15789 W Sapphire AVE Kerman, CA 93630	08/11/2022	Mavrikis, George	Final (CNST INSP)	R - Single Family Residence (Fire Sprinklered NFPA13D)	Project Final
Villa Sorano - Crown Homes - Lot 83 - Plan 1576	15837 W Sapphire AVE Kerman, CA 93630	08/11/2022	Mavrikis, George	Final (CNST INSP)	R - Single Family Residence (Fire Sprinklered NFPA13D)	Project Final
Villa Sorano - Crown Homes - Lot 79 - Plan 1777	15799 W Sapphire AVE Kerman, CA 93630	08/11/2022	Mavrikis, George	Final (CNST INSP)	R - Single Family Residence (Fire Sprinklered NFPA13D)	Project Final



Villa Sorano - Crown Homes - Lot 80 - Plan 1677	15809 W Sapphire AVE Kerman, CA 93630	08/11/2022	Mavrikis, George	Final (CNST INSP)	R - Single Family Residence (Fire Sprinklered NFPA13D)	Project Final
Villa Sorano - Crown Homes - Lot 84 - Plan 1300	15847 W Sapphire AVE Kerman, CA 93630	08/11/2022	Mavrikis, George	Final (CNST INSP)	R - Single Family Residence (Fire Sprinklered NFPA13D)	Project Final
Villa Sorano - Crown Homes - Lot 89 - Plan 1576	15895 W Sapphire AVE Kerman, CA 93630	08/12/2022	Mavrikis, George	Final (CNST INSP)	R - Single Family Residence (Fire Sprinklered NFPA13D)	Project Final
Villa Sorano - Crown Homes - Lot 88 - Plan 1777	15885 W Sapphire AVE Kerman, CA 93630	08/12/2022	Mavrikis, George	Final (CNST INSP)	R - Single Family Residence (Fire Sprinklered NFPA13D)	Project Final
Villa Sorano - Crown Homes - Lot 87 - Plan 1576	15875 W Sapphire AVE Kerman, CA 93630	08/12/2022	Mavrikis, George	Final (CNST INSP)	R - Single Family Residence (Fire Sprinklered NFPA13D)	Pproject Final



Villa Sorano - Crown Homes - Lot 86 - Plan 1576	15865 W Sapphire AVE Kerman, CA 93630	08/12/2022	Mavrikis, George	Final (CNST INSP)	R - Single Family Residence (Fire Sprinklered NFPA13D)	Project Final
Villa Sorano - Crown Homes - Lot 85 - Plan 1576	15855 W Sapphire AVE Kerman, CA 93630	08/12/2022	Mavrikis, George	Final (CNST INSP)	R - Single Family Residence (Fire Sprinklered NFPA13D)	Project Final
Villa Sorano - Crown Homes - Lot 90 - Plan 1777	15838 W Sapphire AVE Kerman, CA 93630	08/12/2022	Mavrikis, George	Final (CNST INSP)	R - Single Family Residence (Fire Sprinklered NFPA13D)	Project Final
Villa Sorano - Crown Homes - Lot 91 - Plan 1777	15828 W Sapphire AVE Kerman, CA 93630	08/12/2022	Mavrikis, George	Final (CNST INSP)	R - Single Family Residence (Fire Sprinklered NFPA13D)	Project Final
Villa Sorano - Crown Homes - Lot 92 - Plan 1300	15820 W Sapphire AVE Kerman, CA 93630	08/12/2022	Mavrikis, George	Final (CNST INSP)	R - Single Family Residence (Fire Sprinklered NFPA13D)	Project Final



Villa Sorano - Crown Homes - Lot 81 - Plan 1576	15817 W Sapphire AVE Kerman, CA 93630	08/12/2022	Mavrikis, George	Final (CNST INSP)	R - Single Family Residence (Fire Sprinklered NFPA13D)	Project Final
Villa Sorano - Crown Homes - Lot 94 - Plan 1677	15800 W Sapphire AVE Kerman, CA 93630	08/12/2022	Mavrikis, George	Final (CNST INSP)	R - Single Family Residence (Fire Sprinklered NFPA13D)	Project Final
Villa Sorano - Crown Homes - Lot 97 - Plan 1677	15781 W Melody AVE Kerman, CA 93630	08/12/2022	Mavrikis, George	Final (CNST INSP)	R - Single Family Residence (Fire Sprinklered NFPA13D)	Project Final
Villa Sorano - Crown Homes - Lot 98 - Plan 1300	15793 W Melody AVE Kerman, CA 93630	08/12/2022	Mavrikis, George	Final (CNST INSP)	R - Single Family Residence (Fire Sprinklered NFPA13D)	Project Final
Villa Sorano - Crown Homes - Lot 95 - Plan 1576	15790 W Sapphire AVE Kerman, CA 93630	08/12/2022	Mavrikis, George	Final (CNST INSP)	R - Single Family Residence (Fire Sprinklered NFPA13D)	Project Final



Villa Sorano - Crown Homes - Lot 99 - Plan 1777	15803 W Melody AVE Kerman, CA 93630	08/12/2022	Mavrikis, George	Final (CNST INSP)	R - Single Family Residence (Fire Sprinklered NFPA13D)	Project Final
Villa Sorano - Crown Homes - Lot 82 - Plan 1777	15827 W Sapphire AVE Kerman, CA 93630	08/12/2022	Mavrikis, George	Final (CNST INSP)	R - Single Family Residence (Fire Sprinklered NFPA13D)	Project Final
Bishop Capital LLC	6883 W Yale AVE Fresno, CA 93723	08/18/2022	Mavrikis, George	Pending (CNST INSP)	R - Single Family Residence (Fire Sprinklered NFPA13D)	Pending Final
Villa Sorano - Crown Homes - Lot 113 - Plan 1576	184 N Koleen AVE Kerman, CA 93630	08/19/2022	Mavrikis, George	Final (CNST INSP)	R - Single Family Residence (Fire Sprinklered NFPA13D)	Project Final
Villa Sorano - Crown Homes - Lot 114 - Plan 1677	174 N Koleen AVE Kerman, CA 93630	08/19/2022	Mavrikis, George	Correction Notice Issued (1st)	R - Single Family Residence (Fire Sprinklered NFPA13D)	Not ready for final, still painting



Villa Sorano - Crown Homes - Lot 117 - Plan 1677	144 N Koleen AVE Kerman, CA 93630	08/19/2022	Mavrikis, George	Correction Notice Issued (1st)	R - Single Family Residence (Fire Sprinklered NFPA13D)	Not ready for final, still painting
Villa Sorano - Crown Homes - Lot 119 - Plan 1576	122 N Koleen AVE Kerman, CA 93630	08/19/2022	Mavrikis, George	Correction Notice Issued (1st)	R - Single Family Residence (Fire Sprinklered NFPA13D)	Not ready for final, still painting
Villa Sorano - Crown Homes - Lot 121 - Plan 1300	104 N Koleen AVE Kerman, CA 93630	08/19/2022	Mavrikis, George	Finaled (CNST INSP)	R - Single Family Residence (Fire Sprinklered NFPA13D)	Project Final
Villa Sorano - Crown Homes - Lot 122 - Plan 1677	94 N Koleen AVE Kerman, CA 93630	08/19/2022	Mavrikis, George	Final (CNST INSP)	R - Single Family Residence (Fire Sprinklered NFPA13D)	Project Final
Villa Sorano - Crown Homes - Lot 123 - Plan 1300	81 N Koleen AVE Kerman, CA 93630	08/19/2022	Mavrikis, George	Final (CNST INSP)	R - Single Family Residence (Fire Sprinklered NFPA13D)	Project Final



Villa Sorano - Crown Homes - Lot 125 - Plan 1300	103 N Koleen AVE Kerman, CA 93630	08/19/2022	Mavrikis, George	Final (CNST INSP)	R - Single Family Residence (Fire Sprinklered NFPA13D)	Project Final
Villa Sorano - Crown Homes - Lot 126 - Plan 1576	113 N Koleen AVE Kerman, CA 93630	08/19/2022	Mavrikis, George	Final (CNST INSP)	R - Single Family Residence (Fire Sprinklered NFPA13D)	Project Final
Villa Sorano - Crown Homes - Lot 116 - Plan 1300	154 N Koleen AVE Kerman, CA 93630	08/19/2022	Mavrikis, George	Final (CNST INSP)	R - Single Family Residence (Fire Sprinklered NFPA13D)	Project Final
Villa Sorano - Crown Homes - Lot 118 - Plan 1300	134 N Koleen AVE Kerman, CA 93630	08/19/2022	Mavrikis, George	Final (CNST INSP)	R - Single Family Residence (Fire Sprinklered NFPA13D)	Project Final
Villa Sorano - Crown Homes - Lot 120 - Plan 1576	114 N Koleen AVE Kerman, CA 93630	08/19/2022	Mavrikis, George	Final (CNST INSP)	R - Single Family Residence (Fire Sprinklered NFPA13D)	Project Final



Villa Sorano - Crown Homes - Lot 115 - Plan 1576	164 N Koleen AVE Kerman, CA 93630	08/19/2022	Mavrikis, George	Correction Notice Issued (1st)	R - Single Family Residence (Fire Sprinklered NFPA13D)	Not ready for final, still painting
Villa Sorano - Crown Homes - Lot 124 - Plan 1777	93 N Koleen AVE Kerman, CA 93630	08/19/2022	Mavrikis, George	Final (CNST INSP)	R - Single Family Residence (Fire Sprinklered NFPA13D)	Project Final
Villa Sorano - Crown Homes - Lot 114 - Plan 1677	174 N Koleen AVE Kerman, CA 93630	08/23/2022	Mavrikis, George	Final (CNST INSP)	R - Single Family Residence (Fire Sprinklered NFPA13D)	Project Final
Villa Sorano - Crown Homes - Lot 115 - Plan 1576	164 N Koleen AVE Kerman, CA 93630	08/23/2022	Mavrikis, George	Final (CNST INSP)	R - Single Family Residence (Fire Sprinklered NFPA13D)	Project Final
Single Family Residence	14298 W El MAr AVE Kerman, CA 93630	08/23/2022	Mavrikis, George	Final (CNST INSP)	Not Assigned	Project Final
Villa Sorano - Crown Homes - Lot 117 - Plan 1677	144 N Koleen AVE Kerman, CA 93630	08/23/2022	Mavrikis, George	Final (CNST INSP)	R - Single Family Residence (Fire Sprinklered NFPA13D)	Project Final



Single Family Residence	14278 W El Mar AVE Kerman, CA 93630	08/23/2022	Mavrikis, George	Final (CNST INSP)	R - Single Family Residence (Fire Sprinklered NFPA13D)	Project Final
Villa Sorano - Crown Homes - Lot 119 - Plan 1576	122 N Koleen AVE Kerman, CA 93630	08/23/2022	Mavrikis, George	Final (CNST INSP)	R - Single Family Residence (Fire Sprinklered NFPA13D)	Project Final
Single Family Residence	14281 W El Mar AVE Kerman, CA 93630	08/23/2022	Mavrikis, George	Final (CNST INSP)	R - Single Family Residence (Fire Sprinklered NFPA13D)	Project Final
Single Family Residence	15949 W Regal AVE KERMAN, CA 93630	08/23/2022	Mavrikis, George	Final (CNST INSP)	R - Single Family Residence (Fire Sprinklered NFPA13D)	Project Final
Single Family Residence	14301 W El Mar AVE Kerman, CA 93630	08/23/2022	Mavrikis, George	Final (CNST INSP)	R - Single Family Residence (Fire Sprinklered NFPA13D)	Project Final



Single Family Residence (lot 52)	15847 W Isabella AVE Kerman, CA 93630	08/23/2022	Mavrikis, George	Pending (CNST INSP)	R - Single Family Residence (Fire Sprinklered NFPA13D)	Pending Final
Single Family Residence (Lot 55)	15807 W Isabella AVE Kerman, CA 93630	08/23/2022	Mavrikis, George	Pending (CNST INSP)	R - Single Family Residence (Fire Sprinklered NFPA13D)	Pending Final
Single Family Dwelling	194 N Almond AVE Kerman, CA 93630	08/23/2022	Mavrikis, George	Pending (CNST INSP)	R - Single Family Residence (Fire Sprinklered NFPA13D)	Pending Final
Single Family Residence	15711 Orchard WAY Kerman, CA 93630	08/23/2022	Mavrikis, George	Pending (CNST INSP)	R - Single Family Residence (Fire Sprinklered NFPA13D)	Pending submittal for sprinkler plans
Villa Sorano - Crown Homes - Lot 119 - Plan 1576	15837 W Melody AVE Kerman, CA 93630	08/30/2022	Mavrikis, George	Final (CNST INSP)	R - Single Family Residence (Fire Sprinklered NFPA13D)	Project Final



Villa Sorano - Crown Homes - Lot 101 - Plan 1300	15827 W Melody AVE Kerman, CA 93630	08/30/2022	Mavrikis, George	Final (CNST INSP)	R - Single Family Residence (Fire Sprinklered NFPA13D)	Project Final
Villa Sorano - Crown Homes - Lot 100 - Plan 1576	15815 W Melody AVE Kerman, CA 93630	08/30/2022	Mavrikis, George	Final (CNST INSP)	R - Single Family Residence (Fire Sprinklered NFPA13D)	Project Final
Serrantos Residence	3598 N Chateau AVE Fresno, CA 93723	08/30/2022	Mavrikis, George	Pending (CNST INSP)	R - Single Family Residence (Fire Sprinklered NFPA13D)	Pending Final
Single Family Dwelling	15792 W Melody AVE Kerman, CA 93630	08/31/2022	Mavrikis, George	Pending (CNST INSP)	R - Single Family Residence (Fire Sprinklered NFPA13D)	Pending Final
Single Family Residence (Lot 56)	15795 W Isabella AVE Kerman, CA 93630	08/31/2022	Mavrikis, George	Pending (CNST INSP)	R - Single Family Residence (Fire Sprinklered NFPA13D)	Pending Final



Single Family Dwelling	15804 E Melody AVE Kerman, CA 93630	08/31/2022	Mavrikis, George	Pending (CNST INSP)	R - Single Family Residence (Fire Sprinklered NFPA13D)	Pending Final	
Single Family Dwelling	15838 W Regal AVE Kerman, CA 93630	08/31/2022	Mavrikis, George	Pending (CNST INSP)	R - Single Family Residence (Fire Sprinklered NFPA13D)	Pending Final	
Single Family Dwelling	15860 W Regal AVE Kerman, CA 93630	08/31/2022	Mavrikis, George	Pending (CNST INSP)	R - Single Family Residence (Fire Sprinklered NFPA13D)	Pending Final	
Single Family Dwelling	15868 W Regal AVE Kerman, CA 93630	08/31/2022	Mavrikis, George	Pending (CNST INSP)	R - Single Family Residence (Fire Sprinklered NFPA13D)	Pending Final	
	TOTAL: Fire Sprinkler System – Residential						

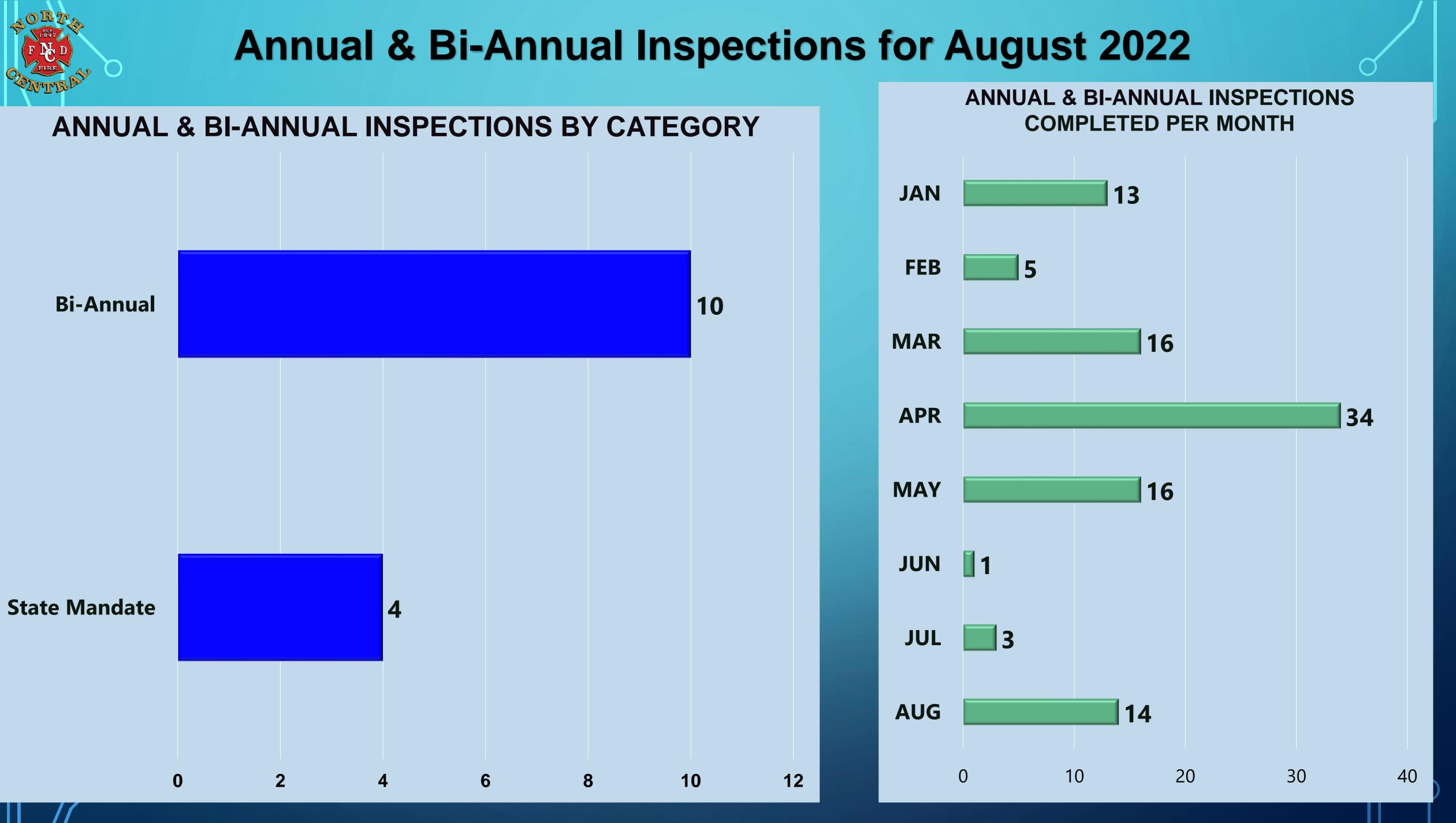


New Co									
Occupancy	Address	Date	Inspector	Action	Occupancy Type	Notes			
Kerman Star Motel	566 S Madera AVE Kerman, CA 93630	08/18/2022	Mavrikis, George	Correction Notice Issued (1st)	R Occupancies (Hotels, Apartments, Day Cares) State Mandate	Paint curb RED in front of Hydrant & FDC Blue Street Marker missing			
Sky Park Office Building	4384 W Spaatz AVE Fresno, CA 93722	08/18/2022	Mavrikis, George	Final (CNST INSP)	B Occupancies (Business)	Project Final			
Handi Stop Liquor Store	15016 W Whitebridge AVE Kerman, CA 93630	08/23/2022	Mavrikis, George	Final (CNST INSP)	B Occupancies (Business)	Project Final			
		TOTAL: New Construction – Commercial							



New Co						
Occupancy	Address	Date	Inspector	Action	Occupancy Type	Notes
Biola Project – Res Home Expansion	4815 N 7th ST Biola, CA 93606	08/30/2022	Mavrikis, George	Final (CNST INSP)	R - Single Family Residence (Fire Sprinklered NFPA13D)	Project Final
		01				







# **Public Education Statistics for August 2022**

